Salem District

Lost Prairie

Area of Critical Environmental Concern Guidebook

T6S-R9W

T7S-R9W

Lost Prairie ACEC 6-9-34.1



Reid Schuller and Ronald L. Exeter





Authors

Reid Schuller is a plant ecologist, Western Stewardship Science Institute, PO Box 1173, Bend, Oregon 97709.

Ronald L. Exeter is a botanist, Salem District, Marys Peak Resource Area, U.S. Department of Interior, Bureau of Land Management, 1717 Fabry Road SE, Salem, OR 97306.

Design and Layout

Tim Jacobsson is a Visual Information Specialist, Salem District, U.S. Department of Interior, Bureau of Land Management, 1717 Fabry Road SE, Salem, OR 97306.

As the Nation's principal conservation agency, the Department of Interior has responsibility for most of our nationally owned public lands and natural resources. This includes fostering economic use of our land and water resources, protecting our fish and wildlife, preserving the environmental and cultural values of our national parks and historical places, and providing for the enjoyment of life through outdoor recreation. The Department assesses our energy and mineral resources and works to assure that their development is in the best interest of all people. The Department also has a major responsibility for American Indian reservation communities and for people who live in Island Territories under U.S. administration.

No warranty is made by the Bureau of Land Management as to the accuracy, reliability, or completeness of these data for individual use or aggregate use with other data. Original data was compiled from multiple source data and may not meet U.S. National Map Accuracy Standards of the Office of Management and Budget. This product was developed through digital means and may be updated without notification. Marys Peak Resource Area, Salem District, BLM

Front Cover: Lost Prairie from the northeast looking southwest. All photos by Ron Exeter.



Abstract

Schuller, Reid; Exeter, Ronald L. 2009. Lost Prairie Area of Critical Environmental Concern (ACEC) Guidebook.18 p.26

This guidebook describes the prominent biological and environmental features of Lost Prairie, a 24.28-ha (60-ac) tract located within the Oregon Coast Range, Lincoln County, Oregon. Special features include a 8.5-ha (21-ac) montane fen, and populations of six rare species including: three vascular plant species, two lichens, and one moss. The site has been designated as an Area of Critical Environmental Concern (ACEC) in the 1995 Salem District Resource Management Plan, Salem District, Bureau of Land Management.

Keywords: Lost Prairie ACEC, Montane fen, Bureau of Land Management, rare plant species, sphagnum.

Preface

Area of Critical and Environmental Concern (ACEC) designations highlight areas where special management attention is needed to protect, and prevent irreparable damage to, important historic, cultural, and scenic values, fish, or wildlife resources or other natural systems or processes; or to protect human life and safety from natural hazards. The ACEC designation indicates to the public that the BLM recognizes that an area has significant values and has established special management measures to protect those values. In addition, designation also serves as a reminder that significant values or resources exist which must be accommodated near or within an ACEC. Designation may also support a funding priority (BLM manual 1613.02).

The Federal Land Policy and Management Act (FLPMA) provides for ACEC designation and established national policy for the protection of public land areas of critical environmental concern. Section 202(c) (3) of the FLPMA mandates the agency to give priority to the designation and protection of ACEC's in the development and revision of land use plans. The BLM's planning regulations (43 CFR 1610.7-2) establish the process and procedural requirements for the designation of ACEC's in resource management plans and in plan amendments (BLM manual 1613.02).

To be considered as a potential ACEC and analyzed in resource management alternatives, an area must meet the criteria of both relevance and importance, as established and defined in 43 CFR 1610.7-2.

A. Relevance.

An area meets the "relevance" criterion if it contains one or more of the following:

- 1. A significant historic, cultural, or scenic value (including but not limited to rare or sensitive archeological resources and religious or cultural resource important to Native Americans).
- 2. A fish and wildlife resource (including but not limited to habitat for endangered, sensitive or threatened species, or habitat essential for maintaining species diversity).
- 3. A natural process or system (including but not limited to endangered, sensitive, or threatened plant species; rare, endemic, or relic plants or plant communities which are terrestrial, aquatic, or riparian; or rare geological features).



4. Natural hazards (including but not limited to areas of avalanche, dangerous flooding, landslides, unstable soils, seismic activity, or dangerous cliffs). A hazard caused by human action may meet the relevance criteria if it is determined through the resource management planning process that it has become part of a natural process.

B. Importance.

The value, resource, system, process, or hazard described above must have substantial significance and values in order to satisfy the importance criteria. This generally means that the value, resource, system, process, or hazard is characterized by one or more of the following:

- 1. Has more than locally significant qualities which give it special worth, consequence, meaning, distinctiveness, or cause for concern, especially compared to any similar resource.
- 2. Has qualities or circumstances that make it fragile, sensitive, rare, irreplaceable, exemplary, unique, endangered, threatened, or vulnerable to adverse change.
- 3. Has been recognized as warranting protection in order to satisfy national priority concerns or to carry out the mandates of FLMPA.
- 4. Has qualities which warrant highlighting in order to satisfy public or management concerns about safety and public welfare.
- 5. Poses a significant threat to human life and safety or to property.

Criteria Evaluation.

An interdisciplinary team screens the ACEC nominations to see if the area meets the relevance and importance criteria. The Field Manager, with the District Manager concurrence approves the relevance and importance criteria. Areas which meet the criteria are called Potential ACEC's. Areas which do not meet the criteria are dropped from the process, but are acknowledged in the planning process.

Special Management Attention.

To be designated as an ACEC, an area must require special management attention to protect the important and relevant values. "Special management attention" refers to management prescriptions developed during preparation of a Resource Management Plan (RMP) or amendment expressly to protect the important and relevant values of an area from the potential effects of actions permitted by the RMP. A management prescription is considered to be special if it is unique to the area involved and includes terms and conditions specifically to protect the important and relevant values occurring on that area. Special management often provides for consultation and coordination with identified groups and/or experts having interest or expertise in the affected values (BLM manual 1613.12).

<u>Develop Management Prescriptions for Potential ACEC's.</u>

Management prescriptions must be developed for all potential ACEC's. At least one prescription for each potential ACEC must be developed which provides special management attention (BLM manual 1613.22).



<u>Identifying Factors Which Influence Management Prescriptions.</u>

The factors will vary based on the planning issues and resources in the planning area. They are primarily identified and evaluated during the analysis of the management situation (BLM manual 1616.4). These factors are important in the development of management prescriptions for potential ACEC's. Factors to consider include, but are not limited to, the following:

- 1. Conditions or trends of the potential ACEC. What is the current condition of the resource(s) or hazard involved? What is the trend in its condition? Can degradation be stopped? Is it reversible? What is the capability of the resource or hazard in terms of the level ad type of use it can sustain without risk or threat?
- 2. Relationship to other resources or activities. What measures can be taken to reduce the adverse effects of other resource uses on the potential ACEC? Are resources uses contributing to the degradation of or threatening the existence of the important and relevant values? What land and resources uses would be compatible and under what conditions should they be conducted or permitted in order to protect the important and relevant values? What uses or actions would not be compatible with protection of the identified values even when conditioned? Considering the objectives of the RMP alternative, do the values of other resources outweigh the need for protection of the important and relevant values?
- 3. Opportunities for protection and/or restoration of potential ACEC values. What measures can be taken to protect the potential ACEC values without restricting other resource uses? Is it feasible to protect the resource value(s) or reduce or minimize the threats from hazards?

Monitoring and Management of ACEC's.

General guidance on monitoring is set forth in BLM manual 1616.9.

The Lost Prairie ACEC described in this document is administered by the Bureau of Land Management (BLM), U.S. Department of the Interior. The BLM Salem District office has ACEC program administrative responsibility, and the Marys Peak Resource Area has on-the-ground management responsibility for the ACEC. Individuals or organizations wishing to visit or use the site should contact the resource area field manager in advance and provide information about the purpose of their visit, specific areas within the ACEC that will be visited, group size, timing of the visit, and planned activities. Research projects, educational visits, and collection of specimens from the site require prior approval. There may be limitations on public use.



Table of Contents

Introduction 1
Access and Accommodations 1
Environment 3
Climate
Vegetation4
Fauna
Disturbance History 7
Maps and Aerial Photography
Acknowledgments
English Equivalents
Appendix 1: Plants
Appendix 2: Bryophytes - Liverworts 12
Appendix 3: Bryophytes - Mosses 13
Appendix 4: Amphibians, Reptiles, Birds, and Mammals 14
References



Introduction

Lost Prairie Area of Critical Environmental Concern (ACEC) is a 32.38-ha (60-ac) tract of land occupying a portion of the upper reaches of the Salmon River drainage, including a mid-elevation basin within the Oregon Coast Range. Lost Prairie was designated as an ACEC in 1984 (Federal Register 49) to protect a rare example of mid- to highelevation sedge fen, Sphagnum (see app. 1 for a list of species names and authorities) bog and beaver marsh in the Oregon Coast Range ecological province (Dyrness et al. 1975, O.N.H.P. 2003). Populations of rare plants including: Erythronium elegans (Coast Range fawn-lily), Anemone oregana var. felix (Felix anemone), and Fritillaria camschatcensis (Indian rice) also occur at Lost Prairie. The presence of two rare lichens (Hypogymnia duplicata, Platismatia lacunosa), and a rare moss (Tetraplodon mnioides) (O.N.H.I.C. 2007) provide further justification for designation of the site. In addition, Lost Prairie supports a diverse array of vascular plants and bryophyte species that would be considered as uncommon in the coastal coniferous forests of northwestern Oregon.

Lost Prairie was originally designated as an ACEC in 1984 (Federal Register 1984) in the Salem District Management Framework Plan (MFP) (USDI BLM 1984). The site was subsequently re-designated in May, 1995 in the Salem District Resource Management Plan (RMP) (USDI BLM 1995). The ACEC is administered by the Salem District Bureau of Land Management (BLM) and managed as part of the Marys Peak Resource Area.

Access and Accommodations

Vehicle access is through gated, private lumber company roads. Permission is required to cross these lands. Contact the Salem BLM, Marys Peak Resource Area for current access information.

From the town site of Grande Ronde, Oregon, travel west on Highway 18 to the Murphy Grade road located west of milepost 17, and turn south (locked gate). Murphy Grade road

(also known as the "100 road") is located just west of the green Murphy summit road sign and where two westbound lanes merge into one. Proceed on the 100 road (portions are also known as "road 6") past the junction of the 300 road at 7.5 mi (12 km). At 7.9 mi (12.7 km), turn right on the 200 road, then right onto road 210 (fig. 1) and travel approximately 1.3 km (0.8 mi) and park.

There are no developed trails within Lost Prairie ACEC although foot access into the central portions of the site may be gained off of adjacent logging roads (fig. 1). Lodging accommodation is available in Grande Ronde, Lincoln City, and Salem, Oregon.

Environment

Lost Prairie occupies a mid- to upper-elevation bench along the upper reaches of the Salmon River in Lincoln County, Oregon. Elevations range from 701 to 884 m (2300 to 2900 ft) within the ACEC (fig. 2). Parent material underlying the montane fen is partially decomposed organic material over alluvium and colluvium derived from igneous and sedimentary rock.

Slightly more than half of the ACEC (12.55-ha (31-ac) supports soils that have been mapped as Histic Cryaquepts, 0 to 3 percent slopes. These organic soils occur along drainageways and on benches in the upper reaches of the Salmon River. They are very poorly drained and experience frequent ponding. Depth to water table varies with yearly and seasonal variation in precipitation between 0 and 30 cm (0 and 12 in) USDA-NRCS 2007). A typical profile includes:

0 to 20 cm (0 to 8 in) peat 20 to 30 cm (8 to 12 in) muck 30 to 41 cm (12 to 16 in) silty clay loam 41 to 91 cm (16 to 36 in) gravelly sandy loam 91 to 152 cm (36 to 60 in) cobbly loam

Depth to a restrictive feature exceeds 203 cm (80 in) in this soil mapping unit (USDA-NRCS 2007).

The remainder of the ACEC (as mapped by soil maps) is terrestrial upland that has been mapped as the Valsetz-Yellowstone complex



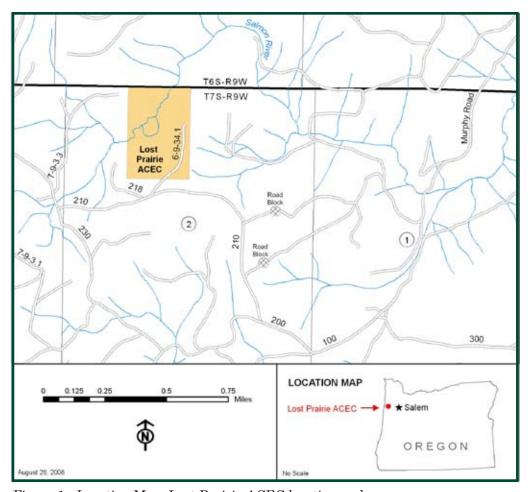


Figure 1 - Location Map: Lost Prairie ACEC location and access.

with slopes steepness ranging between 3 to 30 percent. Valsetz soil is moderately deep and well drained and formed in colluvium derived from volcanic material. The surface layer is brown cobbly loam about 13 cm thick. The upper part of the subsurface is reddishbrown very cobbly loam about 23 cm thick, and the lower part is brown and strongly brown extremely cobbly loam about 56 cm thick Fractured basic igneous rock is at a depth of about 91 cm. The Valsetz component of this complex is classified as medial-skeletal, frigid Typic Haplocryands (Shipman 1997, USDANRCS 2007).

Yellowstone soil is shallow and somewhat excessively well drained. The surface layer is dark reddish-brown stony cobbly loam about 25 cm thick. The subsurface is dark reddish-brown extremely cobbly loam about 20 cm thick. Fractured basic igneous rock occurs at a depth of about 45 cm. The Yellowstone

component of this complex is classified as medial-skeletal, frigid Lithic Haplocryands (Shipman 1997, USDA-NRCS 2007).

Climate

The climate of Lost Prairie is strongly maritime, owing to its proximity to the Pacific Ocean. By mid-June, a high pressure system develops off the Oregon coast, and north to northwesterly winds deflect storms to the north resulting in periods of clear skies. Summers are usually moderately dry and warm with the June-August period receiving about 5 percent of the total annual precipitation (Christy 2004, Western Regional Climate Center 2007).

Between October and April, low-pressure weather systems generated in the Gulf of Alaska bring extended and occasionally strong



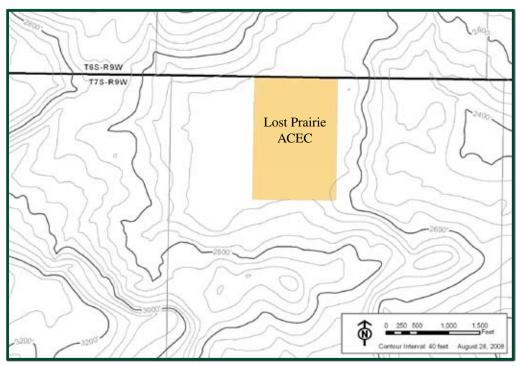


Figure 2 - Lost Prairie ACEC boundary and topography.

cyclonic storms to the Oregon Coast Range. These winter storms are accompanied by south to southwesterly winds, and by heavy precipitation in the form of both rain and snow. Eighty-five percent of the annual total precipitation occurs between October and April. Fall, winter, and spring are typically cool and wet Western Regional Climate Center 2007.

Meteorological data are taken from Laurel Mountain (station 354776) and summarized in Table 1, the nearest climate station of comparable elevation in the Oregon Coast Range, (Western Regional Climate Center 2007). The Laurel Mountain station is on the mountain summit at 1094 m (3,589 ft) elevation. Lost Prairie occurs at 853 m (2,800 ft) elevation, and is probably somewhat drier,

warmer, and has less snow accumulation than the Laurel Mountain climate station would indicate. Lost Prairie ACEC is located approximately 32 km (20 mi) northwest of the Laurel Mountain climate station.

Snowfall may occur from October through May. The highest monthly snowfall averages are between December and March. During the 1978-2007 time period, the highest average monthly snowfall of 61 cm (23.9 in) occurred in February, with February also averaging the highest monthly maximum snow depths of 25.4 cm (10 in) (Western Regional Climate Center 2007).

Table 1. Summary of Meterological data

Period of Record: 3/1/1978 to 6/30/2007 – LAUREL MOUNTAIN, OREGON (354776)				
Average minimum January temperature	-0.8 °C (30.5 °F)			
Average maximum January temperature	4.4 °C (40.0 °F)			
Average minimum July temperature	9.3 °C (48.7 °F)			
Average maximum July temperature	18.7 °C (65.6 °F)			
Average annual precipitation	3106 mm (122.30 in)			
Average June-August precipitation	156 mm (6.14 in)			
Average annual snowfall	3048 mm (120 in)			



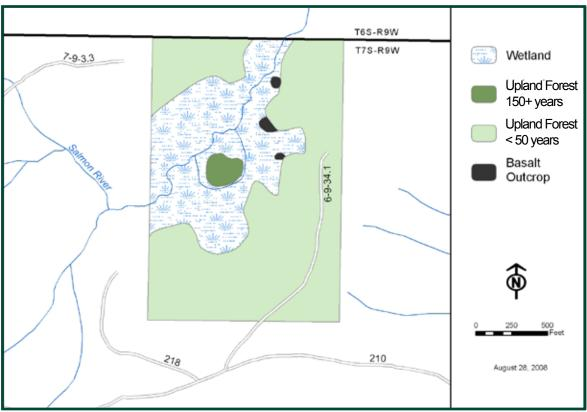


Figure 3 - Stand Age-class distribution in Lost Prairie ACEC.



Center basalt outcrop



Riparian channel located on west boundary





View of Lost Prairie, 'meadow' from NE corner to SW

Vegetation

The primary reason for designation of Lost Prairie as an ACEC is the occurrence of the montane fen¹ (ONHP 2003). The majority of the fen is non-forested. Within this area, the fen consists of low hummocks of Vaccinium caespitosum (Dwarf huckleberry) interspersed around seasonally-flooded openings with a variable cover of *Carex obnupta* (Slough sedge). C. aquatilis var. dives (Water sedge). C. exsiccata (Western inflated sedge), C. urticulata (Northwest Territory sedge) and other graminoids. Vaccinium caespitosum is widespread and common throughout the fen, except is locally sparse in some areas. Salix scouleriana (Scouler willow) and Spiraea douglasii (Rose spirea) both have patchy distributions and occasionally dominate as tall- or medium-sized shrubs. Sanguisorba officinalis (Official burnet) is a major herbaceous species in many areas of the fen. Stunted growth forms of Spiraea douglasii, Carex obnupta and Camassia quamash (Camas) suggest that the soil has low nutrient status. Sphagnum mendocinum and Aulacomnium palustre are the dominant mosses to occur among the Vaccinium hummocks (Christy 1984). Grasses such as Deschampsia cespitosa (Tufted hairgrass), Calamagrostis stricta var. inexpansa (Northern reedgrass), and Agrostis exarata (Spike bentgrass) occasionally occupy the herb layer. Felix anemone and Indian Rice are rare plants that occur within the fen (ONHP 2003, ONHIC 2007). See table 2 for a summary of rare vascular plants, lichens and mosses of Lost Prairie.

In the center of the fen a habitat "island" of less than 0.4-ha (1-ac) supports a conifer stand of approximately 150 years (see figure 3 and 4). This area is dominated by Pseudotsuga menziesii (Douglas-fir), Tsuga heterophylla (Western hemlock), Thuja plicata (Western red cedar), Pinus monticola (Western white pine), Rhododendron macrophyllum, and Gaultheria shallon (Salal). Similar habitats occur as a thin band around the margins of the fen and are not represented on figure 3, but are identifyable on figure 4. Similar shrub habitats occur on logs and elevated areas within and surrounding the fen.

Three small basalt outcrops occur along the fen margin (see figure 3 & 4). These sparsely vegetated areas support Saxifraga (Saxifrage) sp., Allium crenulatum (Olympic onion), mosses such as Andreaea sp. and Codriophorus sp., and lichens (Cladina rangiferina).

The forested portion of the ACEC consists of a 15.8-ha (39-ac) ~ 35 year-old Douglas-fir and western hemlock stand. The surrounding forested portion of Lost Prairie ACEC was harvested for timber in the mid-1970s. The resulting, second growth stands form a mosaic of dense conifers with sparse to absent shrub and herb cover (see figure 4). This alternates and intergrades with dense, impenetratable thickets of Rhododendron macrophyllum (Pacific rhododendron), Vaccinium spp. (huckleberry) and Gaultheria shallon (Salal) or a mixture of both. In addition, numerous rare plant species occur at Lost Prairie. An updated list of vascular plants which are known to occur at Lost Prairie is included in appendix 1. * See Figure 3 and Figure 4 for Age Class Distribution.

¹ A fen is a type of freshwater wetland fed by surface and/or groundwater. The flora of fens is characterized by their water chemistry. Fens are often confused with bogs, which are fed primarily by rainwater and often inhabited by certain sphagnum moss, making them acidic.





Figure 4 - 2005 aerial photograph of Lost Prairie ACEC.



Deep pond located south of Basalt outcrop facing the "center island" of conifers.



Young upland forest with small meadow amongst stumps. This habitat is common around the margins of the fen.



Table 2. Rare vascular plants, lichens and mosses of Lost Prairie - their global, federal, and state status' (ONHP 2003, ONHIC 2007).

Species Name	ONHP rank	Federal status	ODA list	ORNHIC list	BLM list
Anemone oregana var. felix	G4 T2 S1	listed as species of concern	-	list 2	x
Erythronium elegans	G1 S1	listed as species of concern	LT listed as threatened	list 1	x
Fritillaria camschatcensis	G5 S1	-	-	list 2	X
Hypogymnia duplicata (lichen)	G4 S2	-	-	list 3	Χ
Platismatia lacunosa (lichen)	G3G4 S3	-	-	list 4	Tracking
Tetraplodon mnioides (moss)	G4 S2	-	-	list 2	X = sensitive

Fauna

Elk frequent Lost Prairie and roam over 30 mi² of the Slick Rock – Warnick Creek watershed. The herd uses the ACEC for foraging and escape cover. In 1986 the herd of 150 was determined to be increasing in size (Elliott et al. 1986).

Reptiles, amphibians, birds, and mammals known or expected to occur within the ACEC are listed in appendix 4. These lists have been compiled from a combination of field observations and published literature and together represent a provisional list of species expected to occur within or use the ACEC for portions of their life cycles (Csuti et al. 1997, USDI BLM 2007).

Disturbance History

The Oregon Coast Range is characterized by a pattern of large-scale (some greater than 20,000 ac), infrequent (150- to 300-year mean fire-return interval) stand-replacement fires typical of cool moist climates where lightning is uncommon (Agee 1990). Large fires such as the 1933 Tillamook Fire are part of recent Oregon Coast Range fire history. Almost all coniferous forests within the *Tsuga* heterophylla Zone are first- or multi-generation stands originating from fire. Proximity to historic wildfire areas suggests that at least periodically, wetlands such as Lost Prairie may burn. However, no detailed fire history data has been collected within the ACEC. About 3.2 km (2 mi) northwest of Lost Prairie

Juday (1976) examined Douglas-fir growth rings on stumps in a clearcut adjacent to the old-growth stand within Saddle Bag Mountain Research Natural Area (RNA) and concluded that there had been no major disturbance (in the immediate vicinity) since approximately 1300. Hines (1971) surmised that the absence of Douglas-fir fire scars and charcoal in soil profiles on Saddle Bag Mountain may be attributed to the high rainfall on Saddle Bag Mountain. However, other locations on Saddle Bag Mountain have experienced wildfire in recent history (USDI BLM 2006).



Maps and Aerial Photography

Maps applicable to Lost Prairie ACEC: Topographic—Stott Mountain 7.5 minute 1:24,000 scale,

1984; BLM Salem District Westside Recreation Map 1:10,560, 1996. Aerial Photography: 2003 color 1:12,000.

Acknowledgments

We thank Michelle Davis for creating and providing maps for this publication, Gary Licata and Scott Hopkins for reviewing the wildlife portion, Tim Jacobsson for formatting and final layout and the Salem District, Bureau of Land Management for providing funding for this project.

English Equivalents

1 hectare (ha) = 2.47 acres (ac)

1 kilometer (km) = 0.62 miles (mi)

1 meter (m) = 3.28 feet (ft)

1 centimeter (cm) = 0.394 inch (in)

1 millimeter (mm) = 0.0394 inch



View of Lost Prairie in late spring.



View of Lost Prairie in mid-summer.



APPENDIX 1 – Vascular Plants, Ferns and Fern Allies^{a, b}

Scientific name

Common name

Pacific silver fir

Coniferous trees

Abies amabilis (Douglas ex Louden) Douglas

ex Forbes

Abies procera Rehder Noble fir Picea sitchensis (Bong.) Carr. Sitka spruce

Pinus monticola Dougl. ex D. Don Western white pine

Pseudotsuga menziesii (Mirbel) Franco. Douglas-fir

Thuja plicata Donn ex D. Don Western red cedar Tsuga heterophylla (Raf.) Sarg. Western hemlock

Deciduous trees >8m (26.3 ft) tall

Alnus rubra Bong. Red alder

Pyrus fusca (Raf.) Schneid. Oregon crabapple

Tall shrubs 2m-8m (6.6-26.3 ft) tall

Acer circinatum Pursh Vine maple

Amelanchier alnifolia (Nutt.) Nutt. ex M. Roem. Saskatoon serviceberry

var. semiintegrifolia (Hook.) C.L. Hitchc. Cytisus scoparius (L.) Link.

Physocarpus capitatus (Pursh) Kuntze

Rhododendron macrophyllum D. Don ex G. Don

Salix scouleriana Barratt ex Hook.

Sorbus sitchensis M. Roemer

Viburnum edule (Michx.)

Scotch broom Pacific ninebark Pacific rhododendron Scouler's willow

Western mountain ash Raf.Squashberry

Medium shrubs 0.5m-2m (1.6-6.6 ft) tall

Arctostaphylos uva-ursi (L.) Spreng. Kinnikinnick

Salal Gaultheria shallon Pursh

Ledum ×columbianum Piper (pro sp.) Labrador tea

 $[glandulosum \times groenlandicum]$

Lonicera involucrata (Richardson) Banks Twinberry honeysuckle

ex Spreng.

Menziesia ferruginea Sm. Fool's huckleberry Ribes lacustre (Pers.) Poir. Prickly current Rosa gymnocarpa Nutt. Baldhip rose Rubus spectabilis Pursh Salmonberry Spiraea douglasii Hook. Rose spirea

Symphoricarpos mollis Nutt. Creeping snowberry Vaccinium caespitosum Michx. Dwarf huckleberry Vaccinium deliciosum Piper Cascade huckleberry Vaccinium ovalifolium Sm. Oval-leaf blueberry Vaccinium parvifolium Sm. Red huckleberry

^a Compiled from numerous sources

^b Nomenclature from vascular plants, ferns, and fern-allies follws the Flora of North America Web site (2006) and the Oregon Flora Project Web site (2006).



Scientific name

Common name

Low shrubs <0.5m (1.6 ft) tall

Cornus canadensis L.

Chimaphila menziesii (R. Br.) Spreng. Linnaea borealis L. var. longiflora Torr. Rubus lasiococcus Gray

Rubus pedatus J.E. Smith

Rubus ursinus Cham. & Schlecht.

Bunchberry dogwood Little Prince's-pine Western twinflower Roughfruit berry Strawberry dwarf bramble California blackberry

Ferns and allies

Athyrium filix-femina (L.) Roth.
Blechnum spicant (L.) Sm.
Botrychium multifidum (Gmel.) Trev
Cystopteris fragilis (L.) Bernh.
Equisetum palustre L.
Lycopodium clavatum L.
Polypodium glycyrrhiza D.C. Eat.
Polystichum munitum (Kaulf.) Presl

Lady fern Deer fern Leathery grapefern Brittle bladderfern Marsh horsetail

Running clubmoss Licorice fern

Western swordfern Bracken fern

Herbs

Allium crenulatum Wieg. Anaphalis margaritacea (L.) B. & H. Anemone oregana Gray var. felix (M.E. Peck) C.L. Hitchc.

Pteridium aquilinum (L.) Kuhn.

Angelica arguta Nutt.
Bistorta bistortoides Pursh
Boykinia elata Torr. & Gray
Caltha leptosepala DC.

Camassia quamash (Pursh) Greene Castilleja miniata Dougl. ex Hook.

Cerastium nutans Raf.

Chamerion angustifolium (L.) Holub Cicuta douglasii (DC.) Coult. & Rose Claytonia parvifolia (Moc. ex DC.) Greene

ssp. parvifolia Digitalis purpurea L. Drosera rotundifolia L.

Epilobium sp. *Equisetum* sp.

Erythronium elegans Hammonds & Chambers Fritillaria camschatcensis (L.) Ker-Gawl.

Galium trifidum L. var. pacificum Wieg. Gentiana sceptrum Griseb.

Hieracium albiflorum Hook.

Hypericum anagalloides Cham. & Schlecht.

Hypericum formosum Kunth var. nortoniae

(M.E. Jones) C.L. Hitchc. Hypericum perforatum L. Hypochaeris radicata L. Leucanthemum vulgare Lam. Olympic onion Pearly-everlasting Felix anemone

Lyell's angelica American bistort Coastal brookfoam White marsh marigold Camas

Giant red Indian paintbrush

Nodding chickweed

Fireweed

Western water hemlock Littleleaf minerslettuce

Purple foxglove Roundleaf sundew Willowherb Horsetail

Coast Range fawn-lily Black lily, Indian rice Treepetal bedstraw King's gentian

White-flowered hawkweed Bog St. John's-wort Western St. John's-wort

Common St. John's-wort Hairy cat's-ear Oxeye daisy



Scientific name

Lilium columbianum Leichtl. in Duchartre Lomatium martindalei Coult. & Rose (Coult.

& Rose

Lotus crassifolius (Benth.) Greene

Lupinus latifolius Lindl. ex J.G. Agardh

Lysichitum americanus Hultén & St. John

Lycopodium clavatum L.

Maianthemum dilatatum(Wood)

A. Nels. & J.F. Macbr.

Maianthemum stellatum (L.) Link.

Osmorhiza berteroi DC. Petasites frigidus L.) Fries var. palmatus (Ait.) Crong.

Platanthera dilatata (Pursh) Lindl. ex Beck

var. dilatata

Platanthera stricta Lindl.

Potamogeton sp.

Pyrola asarifolia Michx. var. asarifolia

Ranunculus flammula L. Ranunculus populago Greene

Rumex acetosella L.

Sanguisorba menziesii Rydb. Saxifraga ferruginea Graham Scoliopus hallii S. Wats.

Senecio jacobaea L.

Senecio triangularis Hook.

var. angustifolius G. N. Jones

Sisyrinchium sp. Solidago canadensis L.

Spiranthes romanzoffiana Cham. Trientalis artica Fisch. ex Hook.

Trifolium repens L. Trifolium sp. Veratrum viride Ait. Veronica officinalis L. Viburnum ellipticum Hook.

Viola palustrus L.

Viola sempervirens Greene Xerophyllum tenax (Pursh) Nutt.

Grasses, sedges and rushes

Agrostis exarata Trin. Aira caryophyllea L. Aira praecox L.

Calamagrostis canadensis (Michx.) P. Beauv.

Calamagrostis stricta (Timm) Koel. ssp. inexpansa (Gray) C.W. Greene

Carex aquatilis Wahlenb. var. dives Kuken.

Carex californica L. H. Bailey Carex echinata Murr. var. echinata Carex exsiccata L. H. Bailey

Carex leptopoda Mack.

Common name

Columbia lily

Cascade desert parsley

Big deervetch

Broadleaf lupine

American Skunk cabbage

Running clubmoss False lily of the valley

Starry false lily of the valley

Sweetcicely Colt's foot

White bogorchid

Slender bog orchid

Pondweed

Liverleaf wintergreen

Greater creeping spearwort

Popular buttercup Sheep sorrel, Sour weed

Menzies' burnet Russethair saxifrage Oregon fetid adderstongue

Tansy ragwort Bog grounsel

Blue eyed grass Canada goldenrod Hooded lady's tresses Northern starflower

White clover Clover

Green false hellebore Common gypsyweed Common viburnum Marsh violet

Redwoods violet Common beargrass

Spike bentgrass Silver hairgrass Little hairgrass Blueioint

Northern reedgrass

Water sedge California sedge Star sedge

Western inflated sedge Taperfruit shortscale sedge



Scientific name Common name

Carex luzulina Olney Woodrush sedge
Carex mertensii J. D. Prescott ex Bong. Mertens' sedge
Carex obnupta Bailey Slough sedge
Carex pachystachya Cham. Chamisso sedge

Carex rossii Boott Ross' sedge

Carex utriculata Boott Northwest Territory sedge

Dactylis glomerata L.OrchardgrassDanthonia californica Bol.California oatgrassDeschampsia cespitosa (L.) Beauv.Tufted hairgrassElymus glaucus Buckl.Blue wildryeFestuca rubra L.Red fescue

Holcus lanatus L. Common velvetgrass

Juncus effusus L. Common rush

Juneus sp. Rush

Luzula multiflora (Ehrh.) Lej. ssp. multiflora Field woodrush

Luzula parviflora (Ehrh.) Desv. Small-flowered woodrush

Poa sp. Bluegrass

Schoenoplectus americanus (Pers.) Volk.

Scirpus macrocarpus J. Presl & C. Presl

Sparganium emersum Rehm.

Chairmaker's bulrush

Panicled bulrush

European bur-reed

APPENDIX 2 – Liverworts $^{c, d}$

Scientific name Authority
Blepharostoma trichophyllum (L.) Dum.

Calypoegeja sp. Cephalozia sp.

Cephaloziella divaricata(Sm.) Schiffn.

Chiloscyphus pallescens (Ehrh. ex Hoffm.) Dum.

Chiloscyphus polyanthus(L.) Corda

Diplophyllum obtusifolium (Hook.) Dum. Douinia ovata (Dicks.) Brid.

Frullania nisquallensis Sull.

Gymnocolea inflata (Huds.) Dum. Marsupella sphacelata (Gieseke) Dum.

Porella navicularis (Lehm. & Lindenb.) Pfieff.

Ptilidium californicum (Aust.) Underw.

Scapania bolanderi Aust.

Scapania paludosa (K. Muell.) K. Muell.

Scapania undulata (L.) Dum.

APPENDIX 3 – Mosses $^{e, f}$

Amblystegium serpens(Hedw.)Schimp. in B.S.G.Andreaea rothii var. rothiiWeb. & MohrAndreaea rupestrisHedw.Antitrichia curtipendula(Hedw.) Brid.Aulacomnium androgynum(Hedw.) Schwaegr.Aulacomnium palustre(Hedw.) Schwaegr.

^c Compiled from numerous sources

^d Nomenclature follows Missouri Botanic Garden website W3MOST (2007)

^e Compiled from numerous sources

^f Nomenclature follows Missouri Botanic Garden website W3MOST (2007)



Scientific name Authority

Brachythecium frigidum (C. Muell.) Besch.

Bryum capillare Hedw.

Calliergon stramineum
(Brid.) Kindb.
Calliergonella cuspidata
(Hedw.) Loeske
Ceratodum purpureus
(Hedw.) Brid.
Dicranella heteromalla
(Hedw.) Schimp.

Dicranum fuscescensTurn.Dicranum scopariumHedw.Ditrichum heteromallum(Hedw.) Britt.Eurhynchium oreganum(Sull.) Jaeg.

Eurhynchium praelongum (Hedw.) Schimp. in B.S.G.

Fontinalis howellii Ren. & Card. Fontinalis neomexicana Sull. & Lesq.

Hylocomium splendens (Hedw.) Schimp. in B.S.G.

Brid.

Hypnum circinale Hook.

Isothecium myosuroides

Hypnum dieckii Ren. & Card. in Roell

Mnium thomsoniiSchimp.Philonotis fontana var. fontana(Hedw.) Brid.Plagiothecium laetumSchimp. in B.S.G.Pleuridium subulatum(Hedw.) Rabenh.Pleurozium schreberi(Brid.) Mitt.Pogonatum contortum(Brid.) Lesq.Pohlia annotina(Hedw.) Lindb.

Pohlia annotina (Hedw.) Lindb.
Pohlia nutans (Hedw.) Lindb.
Polytrichastrum alpinum (Hedw.) G.L. Sm.

Polytrichum commune Hedw.
Polytrichum juniperinum Hedw.

Ehrh. ex Frisv. Racomitrium elongatu Racomitrium heterostichum (Hedw.) Brid. Racomitrium lanuginosum (Hedw.) Brid. Rhizomnium glabrescens (Kindb.) T. Kop. Rhizomnium magnifolium (Horik.) T. Kop. Rhytidiadelphus loreus (Hedw.) Warnst. Rhytidiadelphus squarrosus (Hedw.) Warnst. Rhytidiadelphus triquetrus (Hedw.) Warnst. Sphagnum fuscum (Schimp.) Klinggr.

Sphagnum henryense Warnst.

Sphagnum mendocinum Sull. & Lesq. in Sull.

 $Sphagnum\ palustre$ L. $Sphagnum\ squarrosum$ Crome

Sphagnum subnitens Russ. & Warnst. in Warnst.

Sphagnum subsecundum Nees in Sturm

Tetraplodon mnioides (Hedw.) Bruch & Schimp. in B.S.G.

Trachybryum megaptilum (Sull.) Schof. Ulota megalospora Vent. in Roell

Warnstorfia exannulata (Schimp. in B.S.G.) Loeske



Appendix 4 – Amphibians, reptiles, birds, and mammals g Amphibians

Order	Scientific name	Common name
Caudata	Ambystoma gracile	Northwestern salamander
	$Ambystoma\ macrodactylum$	Long-toed salamander
	Aneides ferreus	Clouded salamander
	$Dicamptodon\ tenebrosus$	Pacific giant salamander
	$Ensatina\ eschscholtzi$	Ensatina
	$Plethodon\ dunni$	Dunn's salamander
	$Plethodon\ vehiculum$	Western redback salamander
	Rhyacotriton variegatus	Southern torrent salamander
	Taricha granulosa	Rough-skinned newt
Anura	Bufo boreas	Western toad
	Pseudacris regilla	Pacific chorus frog
	Rana aurora	Red-legged frog

Reptiles

Squamata Elgaria coerulea Northern alligator lizard

Charina bottae Rubber boa
Coluber constrictor Racer

Contia tenuis Sharptail snake
Eumeces skiltonianus Western skink
Sceloporus occidentalis Western fence lizard

Thamnophis elegans Western terrestrial garter snake
Thamnophis ordinoides Northwestern garter snake
Thamnophis sirtalis Common garter snake

Birds

Anseriformes

Aix sponsa Wood Duck Anas platyrhynchos Mallard

Anas cyanoptera Cinnamon Teal
Lophodytes cucullatus Hooded Merganser

Podicipediformes

Podilymbus podiceps Pied-billed Grebe

Ciconiiformes

Ardea herodias Great Blue Heron
Butorides virescens Green Heron

Falconiformes Accipiter cooperii Cooper's hawk

Accipiter striatusSharp-shinned hawkButeo jamaicensisRed-tailed hawkCathartes auraTurkey vulture

Nomenclature, distribution and habitat characteristics taken from Csuti et al. 1997.



Order Scientific name Common name

Circus cyaneus Northern harrier
Falco sparverius American kestrel

Haliaeetus leucocephalus Bald eagle

Galliformes Bonasa umbellus

Dendragapus fuliginosus Sooty Grouse
Oreortyx pictus Mountain quail

Ruffed grouse

Charadriiformes

Actitis macularia Spotted sandpiper Gallinago delicata Wilson's Snipe Brachyramphus marmoratus Marbled murrelet

Columbiformes

Columba fasciata Band-tailed pigeon Zenaida macroura Mourning dove

Strigiformes

Aegolius acadicusNorthern saw-whet owlBubo virginianusGreat-horned owlGlaucidium gnomaNorthern pygmy owlOtus kennicottiiWestern screech-owl

Strix occidentalis Spotted owl Strix varia Barred owl

Caprimulgiformes

Chordeiles minor Common nighthawk

Apodiformes

Chaetura vauxi Vaux's swift

Selasphorus rufus Rufous hummingbird

Coraciiformes

Ceryle alcyon Belted kingfisher

Piciformes

Colaptes auratusNorthern flickerDryocopus pileatusPileated woodpeckerPicoides pubescensDowny woodpeckerPicoides villosusHairy woodpeckerSphyrapicus ruberRed-breasted sapsucker

Passeriformes

Agelaius phoeniceus Red-winged blackbird Bombycilla cedrorum Cedar waxwing

Carduelis pinus Pine siskin

Carduelis tristisAmerican goldfinchCarpodacus purpureusPurple finchCatharus ustulatusSwainson's thrushCerthia americanaBrown creeper

Chamaea fasciata Wrentit

Cinclus mexicanus American dipper Coccothraustes vespertinus Evening grosbeak



Order Scientific name Common name

Contopus borealis Olive-sided flycatcher

Contopus sordidulus Western wood peewee
Corvus brachyrhynchos American crow

Corvus brachyrhynchos American crow Corvus corax Common raven Cyanocitta stelleri Steller's jay

Dendroica coronataYellow-rumped warblerDendroica nigrescensBlack-throated gray warbler

Passeriformes

Dendroica occidentalis Hermit warbler Dendroica petechia Yellow warbler

Empidonax difficilisPacific-slope flycatcherEmpidonax hammondiiHammond's flycatcherEmpidonax trailliiWillow flycatcherGeothlypis trichasCommon yellowthroat

Ixoreus naeviusVaried thrushJunco hyemalisDark-eyed juncoLoxia curvirostraRed crossbillMelospiza melodiaSong sparrow

Molothrus aterBrown-headed cowbirdMyadestes townsendiTownsend's solitaireOporornis tolmieiMacGillivray's warblerParus atricapillusBlack-capped chickadeeParus rufescensChestnut-backed chickadee

Perisoreus canadensis Gray jay

Pheucticus meelanocephalus Black-headed grosbeak

Pipilo maculattusSpotted towheePiranga rubraWestern tanagerProgne subisPurple martinPsaltriparus minimusBushtit

Regulus satrapaGolden-crowned kingletSialia mexicanaWestern bluebirdSitta canadensisRed-breasted nuthatchSpizella passerinaChipping sparrow

Stelgidopterix serripennis Northern rough-winged swallow

Tachycineta bicolor Tree swallow

Tachycineta thalassina Violet-green swallow

 $Troglodytes \ aedon$ House wren $Troglodytes \ troglodytes$ Winter wren $Turdus \ migratorius$ American robin

Vermivora celata Orange-crowned warbler

Vermivora ruficapillaNashville warblerVireo gilvusWarbling vireoVireo cassiniiCassin's VireoVireo huttoniHutton's vireoWilsonia pusillaWilson's warbler

Zonotrichia leucophrys White-crowned sparrow



Mammals

Order Scientific name Common name

Didelphimorphia

Didelphis virginiana Virginia opossum

Insectivora

Shrew-mole Neurotrichus gibbsii Scapanus townsendii Townsend's mole Coast mole Scapanus orarius Sorex bairdi Baird's shrew Sorex bendirii Pacific marsh shrew

Pacific shrew Sorex pacificus

Insectivora

Fog shrew Sorex sonomae

Sorex trowbridgii Trowbridge's shrew Sorex vagrans Vagrant shrew

Chiroptera

Corynorhinus townsendii Townsend's big-eared bat

Big brown bat Eptesicus fuscus Lasionycteris noctivagans Silver-haired bat

Hoary bat Lasiurus cinereus

Myotis californicus California myotis Myotis evotis Long-eared myotis Myotis lucifugus Little brown myotis Myotis thysanodes Fringed myotis Myotis volans Long-legged myotis

Myotis yumanensis Yuma myotis

Lagomorpha

Lepus americanus Snowshoe hare Sylvilagus bachmani Brush rabbit

Rodentia

Aplodontia rufa Mountain beaver Castor canadensis American beaver

Clethrionomys californicus Western red-backed vole $Erethizon\ dorsatum$ Common porcupine Glaucomys sabrinus Northern flying squirrel

Microtus longicaudus Long-tailed vole Creeping vole Microtus oregoni Microtus townsemdii Townsend' vole Neotoma cinerea Bushy-tailed woodrat

Deer mouse Peromyscus maniculatus Phenacomys albipes White-footed vole Phenacomys longicaudus Red tree vole

Spermophilus beecheyi California ground squirrel



Order	Scientific name	Common name
Rodentia		
	Tamias townsendii	Townsend's chipmunk
	Tamiasciurus douglasii	Douglas' squirrel
	Thomomys mazama	Western pocket gopher
	Zapus trinotatus	Pacific jumping mouse
Carnivora		
	Canis latrans	Coyote
	Felis concolor	Mountain lion
	Lutra canadensis	Northern river otter
	Lynx rufus	Bobcat
	Mephitis mephitis	Striped skunk
	Mustela erminea	Ermine
	Mustela frenata	Long-tailed weasel
	Mustela vison	Mink
	ssp. columbianus	
Carnivora	ssp. coramoranta	
	Procyon lotor	Common raccoon
	Spilogale gracilis	Western spotted skunk
	Urocyon cinereoargenteus	Common gray fox
	Ursus americanus	Black bear
	Vulpes vulpes	Red fox
Artiodactyla		
V	Cervus elaphus	Elk
	Odocoileus hemionus	Black-tailed deer



View of the forested island from the northwest.



Beaver dam in riparian channel on west portion of Lost Prairie.



REFERENCES

Agee, J.K. 1990. The historical role of fire in Pacific Northwest forests. In: Walstad, J., Radosevich, S.; and Sandberg, D., eds. Natural and prescribed fire in Pacific Northwest forests. Corvallis, OR: Oregon State University Press: 25-38.

Bauer, P.; Brown, W.E.; Hukari, J.; Kuust, J.; Lira, E. 1986. Monitoring and management proposals for Saddleback Mountain. Unpublished report on file with: Oregon State University, School of Forestry, Corvallis, OR 97331. [No pagination].

Christy, J. A. 2004. Native freshwater wetland plant associations of northwestern Oregon. Oregon Natural Heritage Information Center, Oregon State University. Portland, Oregon. 246 p.

Csuti, B.; Kimerling, A.J.; O'Neil, T.A.; Shaughnessy, M.M.; Gaines, E.P.; Huso, M.M.P. 1997. Atlas of Oregon wildlife. Corvallis, OR: Oregon State University Press. 427 p. + map.

Dyrness, C.T.; Franklin, J. F.; Maser, C.; Cook, S.A.; Hall, J.D.; Faxon, G. 1975. Research natural area needs in the Pacific Northwest: a contribution to land-use planning. Gen. Tech. Rep. PNW-38. Portland, OR: U.S. Department of Agriculture, Forest Service, Pacific Northwest Forest and Range Experiment Station. 231 p.

Elliott, L.; Keller, P.; Patton, C.; Rech, S.; Yeary, M. 1986. A plan to manage and monitor two areas of critical environmental concern. Unpublished report on file with: Bureau of Land Management, Salem District Office, 1717 Fabry Road SE, Salem, OR 97306.

Esslinger, T. L. 2006. A cumulative checklist for the lichen-forming, lichenicolous and allied fungi of the continental United States and Canada. North Dakota State University: http://www.ndsu.nodak.edu/instruct/esslinge/chcklst/chcklst7.htm (First Posted 1 December 1997, Most Recent Update 10 April 2006), Fargo, North Dakota. (November 15, 2007).

Federal Register. 1984. January 3, 1984, notices. Federal Register. 49(1): 165.

Flora of North America Editorial Committee. 1993+. Flora of North America North of Mexico 13+ volumes. Oxford University Press, New York and Oxford.

Franklin, Jerry F.; C.T. Dyrness. 1988. 2nd edition. Natural vegetation of Oregon and Washington. Oregon State University Press, Corvallis. 452 p.

Hines, William W. 1971. Plant communities in the old-growth forests of north coastal Oregon. Unpublished M. S. thesis. Oregon State University, Corvallis. 135 p.

Juday, Glenn P. 1976. The location, composition, and structure of old-growth forests of the Oregon Coast Range. Corvallis, OR: Oregon State University, Ph.D. dissertation. 206 p.

Missouri Botanical Garden W³MOST database. 2007. Current moss nomenclature and authorities, MOSs TROPICOS, (December 3, 2007). http://mobot.mobot.org/W3T/Search/most. html

Oregon Flora Project. 2006. The Oregon plant atlas. http://www.oregonflora.org/oregonplantatlas.html. (November 26, 2007).

Oregon Natural Heritage Information Center. 2007. Rare, Threatened, and Endangered Species of Oregon. Oregon Natural Heritage Information Center, Oregon State University, Portland, Oregon. 100pp. Also available at http://oregonstate.edu/ornhic/



Oregon Natural Heritage Program. 2003. Oregon natural heritage plan. Salem, OR: Department of State Lands, 167 p.

Shipman, J.A. 1997. Soil survey of Lincoln County area. Newport, OR: USDA NRCS and USFS in cooperation with the Oregon Agricultural Experiment Station. 158 p.

U.S. Department of Agriculture, Natural Resources Conservation Service [USDA NRCS]. 2007a. Plants database: http://plants.usda.gov/ (December 4, 2007)

U.S. Department of Agriculture, Natural Resources Conservation Service [USDA NRCS]. 2007b. Soil maps from Lincoln County, Oregon. http://websoilsurvey.nrcs.usda.gov/app/. (December 28, 2006).

U.S. Department of the Interior, Bureau of Land Management [USDI BLM]. 1984. Salem District Management Framework Plan. On file with: Salem District Office, 1717 Fabry Road SE, Salem, Oregon 97306.

U.S. Department of the Interior, Bureau of Land Management [USDI BLM]. 1995. Salem District Record of Decision and Resource Management Plan. On file with: Salem District Office, 1717 Fabry Road SE, Salem, Oregon 97306. 76p + appendices.

U.S. Department of the Interior, Bureau of Land Management [USDI BLM]. 2006a. . Manual Section 1613. "Areas of Critical Environmental Concern."

U.S. Department of the Interior, Bureau of Land Management [USDI BLM]. 2006b. Forest inventory database. Unpublished report. On file with: Salem District Office, 1717 Fabry Road SE, Salem, Oregon 97306.

Western Region Climate Center. 2007. Oregon climate data. http://www.wrcc.dri.edu/cgi-bin/cliMAIN.pl?or4776 (December 4, 2007).



