

Community Planning & Permitting

Courthouse Annex • 2045 13th Street • Boulder, Colorado 80302 • Tel: 303.441.3930

Mailing Address: P.O. Box 471 • Boulder, Colorado 80306 • www.bouldercounty.org

BOULDER COUNTY PLANNING COMMISSION AGENDA ITEM #2

December 14, 2022 1:30 p.m.

Hybrid Public Hearing

PUBLIC HEARING with PUBLIC TESTIMONY

STAFF: Jeff Moline, Senior Planner (Parks & Open Space)

Ethan Abner, Long Range Planner I (Community Planning & Permitting)

<u>Docket BCCP-22-0001: Environmental Resources Element Maps Update and Reprint of Comprehensive Plan Maps</u>

The Community Planning & Permitting Department is proposing to update several Environmental Resources Element (ERE) Maps to reflect new scientific data, make corrections, and show environmental resource data within municipal boundaries. Community Planning & Permitting is also requesting approval to reprint all the Comprehensive Plan Maps to make clerical updates to the map layout and background reference data such as the current municipal boundaries, however, none of the previously adopted map elements shown on these maps will change. The proposed map changes and updates are not a result of any policy changes within the Comprehensive Plan.

Action Requested by <u>Planning Commission</u>: Approval

PACKET CONTENTS

Item	Pages
Staff Recommendation	1 - 5
Attachment A: Mapping Protocols for Wetlands, Riparian Areas, and Significant Natural Communities in Environmental Resources Element	A1
Attachment B: Draft Updated Wetlands and Riparian Area Map	B1
Attachment C: Draft Updated Rare Plants Areas and Significant Natural Communities Map	C1
Attachment D: Draft Updated Boulder County Plant Species of Special Concern and Significant Natural Communities	D1-D12

Attachment E: Excerpts from Carolyn Holmberg Preserve at Rock Creek Farm Management Plan 2020 Update	E1-E2
Attachment F: Geologic Hazard Map	F1-F2

SUMMARY

The Planning Commission approved the Environmental Resources Element (ERE) maps, an official component of the Boulder County Comprehensive Plan (BCCP) on December 18, 2013. On December 20, 2017, the Planning Commission approved the Document Redesign and Content Update Work Plan (the "Work Plan"), which would allow staff to assess the need for map updates on an annual basis and provide a package of proposed map updates to the Planning Commission for approval. The Work Plan noted that such updates might include "data updates, updates to jurisdictional boundaries, corrections, formatting improvements, adoption of new maps, etc." During several public hearings with the Board of County Commissioners (March 31, 2020) and Planning Commission (February 19, 2020; May 20, 2020) on Docket BCCP-20-0002: BCCP Document Template Conversion-Related Amendments, staff also highlighted its plan to incorporate a redesigned map style as current maps were updated. These updates were unanimously approved as part of Planning Commission Resolution PC-2020-04 and subsequently certified to the Board of County Commissioners.

For this map update, staff is not suggesting any changes to the text or policies of the ERE or BCCP. Rather, staff is requesting approval to make clerical updates to all Comprehensive Plan maps to reflect current municipal boundaries and to ensure formatting is consistent. Staff is also recommending four general changes to the maps and associated information of the ERE maps. These minor changes will aid in the use of ERE maps and incorporate new data, lists, and rankings. As a reminder, these maps are representations of the GIS data that is used by staff when reviewing land use applications, developing plans for Parks and Open Space (POS) properties, and a variety of other purposes.

The proposed ERE map modifications include:

- Displaying environmental resource information in municipalities and county subdivisions on official maps to provide a more comprehensive understanding of resources within the geographic boundaries of the county;
- Correcting issues identified in the Wetlands & Riparian Areas Maps and the Rare Plant Areas & Significant Natural Communities Maps;
- Updating information in the Species of Special Concern and Significant Natural Communities List and associated narrative; and
- Removing Critical Wildlife Habitat #36 from the Critical Wildlife Habitat Map, based on the approved update to the Carolyn Holmberg Preserve at Rock Creek Farm Management Plan in 2020.

The attachments included in this document demonstrate drafts for these proposed changes.

DISCUSSION

Staff is recommending four general changes to the maps and associated information of the ERE.

<u>Updates to the BCCP ERE Maps and Accompanying Mapping Procedures Related to Municipal and County Subdivision Data</u>

The BCCP maps have been inconsistent about the inclusion of municipal and subdivision data. In some maps, and this is generally the case for ERE maps, the resource data are not displayed past the boundary of the municipal jurisdiction or subdivision. Staff's understanding is that in the past the municipal data was generally excluded from the ERE maps because including this data had the potential to give the impression that the county has regulatory control over that land. However, the absence of municipal and subdivision data, and the inconsistency of including or excluding these data, has presented some confusion among staff who are trying to interpret pertinent information for applicants, the public, and decision-makers. For example, wetlands in the unincorporated portions of the county might not end at a subdivision or city limit. Rather, due to current practices, that information is not displayed past municipal and subdivision boundaries. By including this information, county staff can make better recommendations in the land use and POS decision-making processes.

POS and Community Planning & Permitting (CPP) staff have worked together to resolve this issue. Staff agrees that by consistently including the municipal and subdivision data in our BCCP mapping where quality data sets exist (i.e., for cases in which the municipal and subdivision data are relatively complete and of the same quality as the data we have for county areas) we will gain a broader context for the resource characteristics of the area surrounding a subject property located in unincorporated Boulder County. Additionally, this information could be used to inform comments on municipal referral requests. County staff will only use the information to provide geographic context and inform regulatory decisions in unincorporated Boulder County.

The current and proposed mapping approaches are summarized in **Attachment A**. All ERE maps are created using the best available data, but this data is not comprehensive. These data are intended to serve as a geographic trigger to determine whether a closer review or analysis is warranted based on the context and characteristics present in the area. The proposed changes do not result in any changes in designations or land use processes for any private or public properties. **Attachment B** is a draft of the updated Wetlands & Riparian Areas and Rare Plant Areas & Significant Natural Communities BCCP Maps.

<u>Updates and Corrections to BCCP ERE Maps Due to New Information</u>
Staff proposed adjustments to the ERE Wetlands Map due to updated hydrological information, new mapping methods at City of Boulder Open Space & Mountain Parks, and new National Wetland Inventory mapping from the U.S. Fish & Wildlife Services (USFWS).

With respect to non-wetland vegetation communities, the county has received new mapping from a variety of sources which will be updated in the supporting information. This includes new data from the City of Boulder; BCPOS for newly acquired and surveyed properties; changed mapping methodology by local, state, and federal agencies, as well as the United States National Vegetation Classification (USNVC); and information from Rocky Mountain National Park (RMNP). This new information would update the Significant Natural

Communities & Rare Plants Map. Apart from changes due to new data and information, there were some errors discovered in the previous maps and staff proposes that those be addressed.

While most of the new data does involve public lands, some of the proposed changes could add resource designations (i.e., Significant Natural Communities) to private, unincorporated lands to properly reflect the existence of those resources. **Attachment C** is a draft of the updated Rare Plant Areas & Significant Natural Communities Map.

<u>Updates to the Species of Special Concern and Significant Natural Communities List</u>

Most of the agencies that manage lands in Boulder County continually monitor the populations and occurrences of plant and animal species of concern. Additionally, the state and federal governments maintain threatened and endangered species lists. Lastly, the Colorado Natural Heritage Program provides updated statuses on species and significant natural communities. POS staff members review this new information, and based on recent updates, are recommending changes to the list. This updated list is provided as **Attachment D**.

Update to Critical Wildlife Habitat (CWH) Map: Removal of CWH #36

During the 2020 update to the Carolyn Holmberg at Rock Creek Farm (CHP-RCF) Management Plan, staff determined that changed conditions associated with CWH #36 led to a decrease in its overall habitat suitability. The original intention for the designation of this area as CWH was to support burrowing owl nesting. However, nesting has not occurred since 2012 and while this is not a guarantee that nesting might not occur in the future, staff is reasonably confident that the regional changes as well as local changes have resulted in conditions that are no longer favorable for burrowing owl nesting within these 40 acres.

Examples of regional changes include significant development in eastern Boulder County, which has destroyed hundreds of acres of surrounding prairie dog colonies. Without neighboring prairie dog colonies, dispersal and natural movement patterns of the prairie dogs is no longer possible. This change impacts burrowing owls and the number of suitable nesting sites in eastern Boulder County has declined dramatically. Consequently, the source populations of burrowing owls have also been negatively impacted.

Since 2012, the agricultural tenant of CHP-RCF has intensified farming operations consistent with their lease, including the installation of pivot irrigation, increased visitation as part of the Fall U-Pick-Em pumpkin agritourism, and installation of an overhead utility line. These changes adjacent to the 40-acre parcel have reduced the suitability of the habitat to support nesting burrowing owls. These forty acres were, in essence, an island within active agricultural activities. Unfortunately, combined with the regional changes, and the intensified farming operations, 40 acres is not enough area to provide a buffer to these disturbances and support functioning habitat.

Staff's recommendation to remove the 40-acre preserve, which is outlined in **Attachment E**, was determined after careful consideration of all these factors during the management planning process. With the implementation of the updated management plan, staff is recommending the corresponding removal of the CWH designation of the site. At the same time, POS is managing portions of the property where burrowing owls have more recently nested in a way that would continue and support their use of the southern and western sections of the site. Across the county, the designation of CWHs can promote the importance

of these areas, but at times, external factors beyond the county's control may make these designations inappropriate. This is the case with CWH #36. See Figure 1 below for an excerpt of the Critical Wildlife Habitat and Migration Corridors Map.

Reprint of Comprehensive Plan Maps

Staff are also recommending approval of the request to reprint all Comprehensive Plan Maps to incorporate clerical updates, which include changes to the map formatting and background reference data (i.e., municipal boundaries). None of the previously adopted map elements shown on these maps will change. At a Planning Commission meeting in December 2017, staff noted that they would assess the need for map updates on an annual basis and bring forward updates as appropriate. At that time, staff had anticipated reviewing—with the potential to update—formatting of all Comprehensive Plan Maps as part of the document redesign. Approving this request will allow staff to complete that work, which was approved in concept by Planning Commission, and ensure map formatting is consistent.

For reference, the Geologic Hazards Map (**Attachment F**) uses the county's new map format. If approved, the following maps will be updated to match this map format:

- View Protection Corridors (2017, uses current ERE format)
- ERE Maps (2013, uses a format created by Parks & Open Space)
- All other Comprehensive Plan Maps (1998-1999, first GIS-based version)

PUBLIC ENGAGEMENT

On November 17, 2022, Parks & Open Space staff presented the proposed ERE map updates to the Parks & Open Space Advisory Committee (POSAC). Public comment was collected for a period of one week prior to the POSAC meeting. POSAC unanimously approved the proposed map updates. Docket BCCP-20-0002: BCCP Document Template Conversion-Related Amendments included public engagement activities and the approval of this docket is the basis for the currently proposed reprint of the Comprehensive Plan maps, thus no further public engagement specific to the map reprinting was done as part of this docket.

STAFF RECOMMENDATION

STAFF RECOMMENDS THAT THE PLANNING COMMISSION APPROVE DOCKET BCCP-22-0001, ENVIRONMENTAL RESOURCES ELEMENT MAPS UPDATE AND REPRINT OF COMPREHENSIVE PLAN MAPS.

Attachment A.

Mapping Protocols for Wetlands, Riparian Areas, and Significant Natural Communities in ERE of BCCP

Wetlands

Current Mapping Protocol

- Use data from: BCPOS, City of Boulder, City of Boulder OSMP, RMNP, USFWS National Wetland Inventory.
- Remove wetlands in county subdivisions.
- Remove wetlands in municipal areas. Note: This was done inconsistently.
- Buffer distances based on POS Plant Ecology staff determinations.
- Remove wetlands in open water areas.
- Remove wetlands outside of county boundary.
- Manual edits to data and GIS performed by POS Plant Ecology staff.

Proposed Mapping Protocol

- Use data from: BCPOS, City of Boulder, City of Boulder OSMP, RMNP, USFWS National Wetland Inventory updated by CNHP.
- Buffer distances based on POS Plant Ecology staff determinations.
- Wetlands will <u>not</u> be removed in county subdivisions or municipalities where information is available.
- Remove open wetlands in open water.
- Remove wetlands outside of county boundary.
- Manual edits to data and GIS performed by POS Plant Ecology staff.

Riparian Areas

Current Mapping Protocol

- Use data from: BCPOS, City of Boulder, City of Boulder OSMP, CPW, RMNP, USFWS National Wetland Inventory.
- Remove riparian areas in county subdivisions.
- Remove riparian in municipal areas. Note: This was done inconsistently.
- Buffer distances based on POS Plant Ecology staff determinations.
- Remove riparian areas in open water.
- Remove riparian areas outside of county boundary.
- Manual edits to data and GIS performed by POS Plant Ecology staff.

Proposed Mapping Protocol

- Use data from: BCPOS, City of Boulder, City of Boulder OSMP, RMNP, USFWS National Wetland Inventory updated by CNHP.
- Buffer distances based on POS Plant Ecology staff determinations.
- Riparian Areas will not be removed in county subdivisions or municipalities.
- Remove riparian areas in open water.
- Remove riparian areas outside of county boundary.
- Manual edits to data and GIS performed by POS Plant Ecology staff.

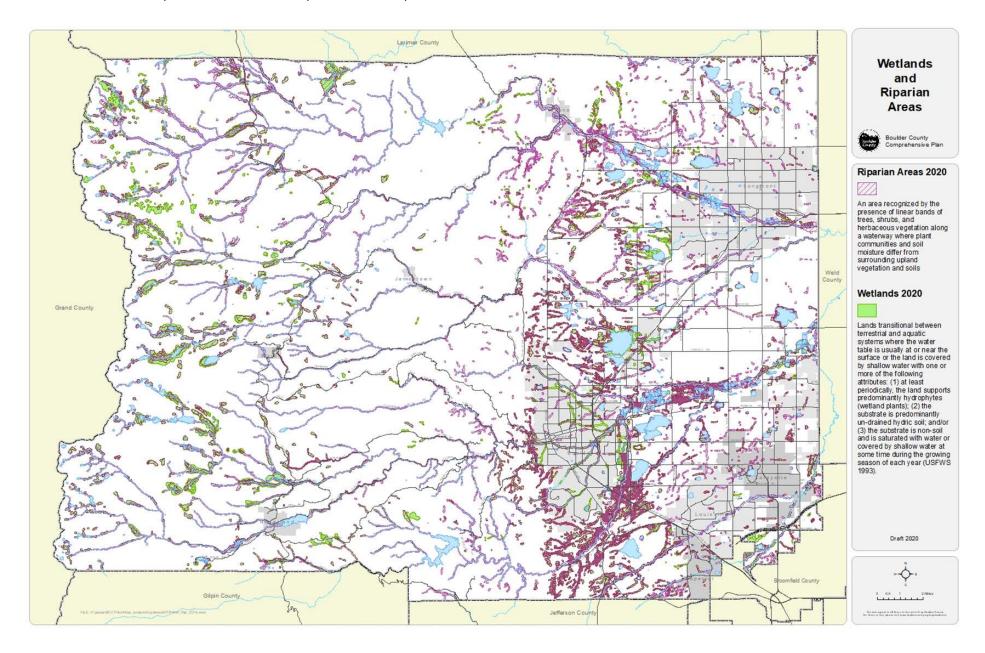
Significant Natural Communities

Current Mapping Protocol

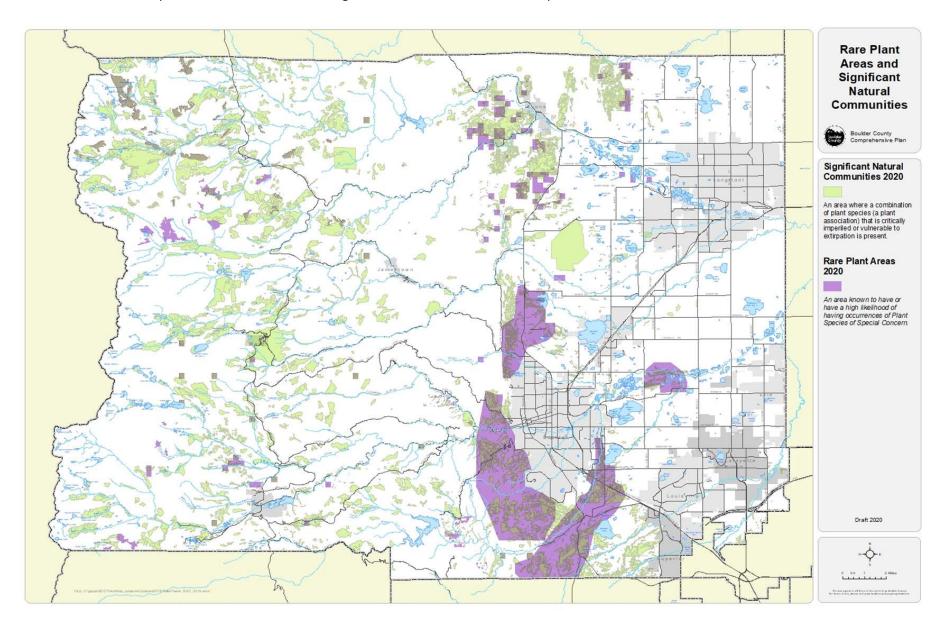
- Use data from: BCPOS, City of Boulder, City of Boulder OSMP, CPW, RMNP, USFS, International Tree Ring Database
- Remove SNC outside of county boundary.
- Generalize feature locations so that sensitive species locations could not be located.
- Apply cartographic representation to create more natural looking features on the maps.

Proposed Mapping Protocol

 The methodology does not appear to need to change for SNC. It doesn't appear that the subdivisions or municipalities were clipped out during the analysis process. I do need to automate this process, so in the process of automating this I will double check that neither were clipped.



ATTACHMENT C. Draft Updated Rare Plant Areas and Significant Natural Communities Map



Attachment D



Boulder County Plant Species of Special Concern and Significant Natural Communities

As described in the recently updated Goals and Policies of the Environmental Resources Elements (the ERE) of the Boulder County Comprehensive Plan, Species of Special Concern include the flora and fauna in the county whose populations may be threatened or endangered, locally rare, experiencing longterm non-cyclical population declines, isolated or restricted to distinct local habitat types, or native species which have ceased to exist within Boulder County. As provided for in Goal B.2 of the ERE, the Boulder County Species of Special Concern List (SSC List) includes this compilation of rare plants and significant natural communities of special status that warrant protection in order to prevent population or habitat loss. The list was developed through consultation with botany and plant ecology professionals in federal, state, and local governmental agencies, non-governmental conservation organizations, local universities, and private consultants, as well as Boulder County conservation experts. The majority of species and communities appearing on this list are recognized by the Colorado Natural Heritage Program (CNHP). CNHP is a non-profit organization sponsored by Colorado State University that tracks and ranks Colorado's rare and imperiled species and habitats. The list comprises species CNHP ranks as critically imperiled, imperiled, or vulnerable to extirpation globally (G1-G3) or statewide (S1-S3). Species ranked as apparently secure or demonstrably secure (G4-G5, S4-S5) are excluded from the list, unless they satisfy other criteria below.

The SSC List is intended to comprehensively document Boulder County species and communities as they exist today. To be listed on the SSC List, a species/community must meet at least one of the required or two or more of the conditional criteria. In some instances, a species has been included on the list even though it does not meet the SSC List criteria. This is based on professional judgment and only occurs with species for which there is presently incomplete or uncertain information available. The list will be updated as more information is learned about individual species or communities including changes to their status. Areas where these resources are known to occur or have a likelihood of occurring are illustrated on the respective maps of the Environmental Resource Element.

Criteria for Designating Plant Species of Special Concern and Significant Natural Communities

Required

- 1. Species/Communities with Federal Status (listed or proposed threatened or endangered -- LT, LE, PT), candidates for listing -- C or under review for listing), e.g., Ute ladies'-tresses orchid (*Spiranthes diluvialis*) LT, G2G3/S2 (U.S. Fish and Wildlife Service 2013, CNHP 2013);
- 2. All G1-G2 and S1-S2 species that are not also federally listed;
- 3. Collectable/Harvestable: Species threatened by collection or harvest including showy varieties of orchids, lilies, penstemon, and cacti;

Conditional

4. Species/communities with U.S. Forest Service Region 2 (USFS R2) sensitive species, ¹ National Park Service (NPS) sensitive species within Rocky Mountain National Park (RMNP)², or City of Boulder Open Space and Mountain Parks (OSMP) sensitive status;

¹ This criterion acknowledges that USFS R2 boundaries extend beyond Boulder County and encompass habitats that do not occur within the county, thus not all USFS R2 sensitive species appear on the SSC List.

- 5. Species/communities that could occur within Boulder County based on known records from adjacent counties or based on known suitable habitat in Boulder County for the species and that CNHP ranks as critically imperiled, imperiled, or vulnerable to extirpation either globally (G1 G3) or statewide (S1 S3), e.g., autumn willow (Salix serissima) G4/S1 and American black currant (Ribes americanum) G5/S2;
- 6. Relictual species/communities having undergone a documented long-term decline or having a critically low population size relative to their historic presence and/or relative abundance in a given ecosystem, e.g., American groundnut (*Apios americana*) G5/S1 and big bluestem prairie dropseed (*Andropogon gerardii Sporobolus heterolepis*) Western Foothills Grassland G2/S1;
- 7. Species/communities endemic to Boulder County or region, e.g., Colorado aletes (*Aletes humilis*) G2G3/S2S3 and Bell's Twinpod (*Physaria bellii*) G2G3/S2S3;
- 8. Species/communities known or thought to be extinct or extirpated in Boulder County, i.e., species that historically occupied and are native to Boulder County, that may exist in surrounding regions, and that may be able to repopulate Boulder County, e.gmanyhead sedge (Carex sychnocephala) G5/SH;
- 9. Species/communities whose populations in the County that are vulnerable to threats⁴ affecting their populations either directly or indirectly, e.g. limber pine (*Pinusflexilis*);
- 10. Species/communities that have a disproportionately large effect on the diversity within the ecosystem(s) they inhabit e.g., montane riparian forests such as quaking aspen/thinleaf alder (*Populus tremuloides / Alnus incana*) Riparian Forest G3/S4;
- 11. Species/communities that are either naturally rare,⁵ at the edge of their range in Boulder County, or are isolated or imperiled, e.g., black spleenwort (*Asplenium adiantum-nigrum*) G5/S1, montane willow carrs such as *Salix bebbiana Wet* Shrubland G3?/S2, and alkali wetlands such as *Suaeda calceoliformisWet Meadow*–GNR/SU;
- 12. Species/communities that support sensitive wildlife, e.g., Western hops (*Humulus neomexicanus*), the only host plant for the Hops Azure (*Celestrina humulus*) G2G3/S2 Northwestern Plains Grassland (*Andropogon gerardii Schizachyrium scoparium*) dominated by big and little bluestem, two native host plants for Arogos skipper (*Atrytone arogos*) G2/G3/S2.

² This criterion acknowledges that that NPS RMNP boundaries extend beyond Boulder County and encompass habitats that do not occur within the county, thus not all NPS RMNP sensitive species appear on the SSC List.

³ Species/communities endemic to Boulder County region indicates a species occurring only in Boulder County and in an adjacent county or counties.

⁴ Direct or indirect threats to the stability of species populations or communities include disturbances such as climate change, disease, residential or commercial development, fire suppression, mechanical forest thinning, prescribed fire, etc.

⁵ Species or communities that are "naturally rare" normally occur in low abundance throughout their range. While their populations may be stable, species that are rare on the landscape are more vulnerable to extirpation compared to species with large populations.

State Scientific Name	State Common Name	CNHP Global Rank	CHNP State Rank	Other Agency Ranking
	GYMNOSPERMS			
Pinus aristata	bristlecone pine	Unranked	Unranked	BCPOS
Pinus flexilis	limber pine	Unranked	Unranked	BCPOS
	FERNS & FERN ALLIES			
Argyrochosma fendleri	Fendler's false cloak-fern	G3	S3	
Asplenium adiantum-nigrum (A. andrewsii)	black spleenwort	G5	S1	OSMP
Asplenium septentrionale	forked spleenwort	G5	S3S4	RMNP, OSMP
Asplenium trichomanes	maidenhair spleenwort	Unranked	Unranked	OSMP
Athyrium filix-femina	common lady-fern	Unranked	Unranked	OSMP
Botrychium campestre var. lineare	prairie moonwort	G3	S2S3	SWAP Tier 2, USFS
Botrychium echo	reflected moonwort	G3	S3S4	RMNP, OSMP
Botrychium furculatum	redbank moonwort	G4	S3	
Botrychium hesperium	western moonwort	G4	S3	RMNP
Botrychium lanceolatum var. lanceolatum	lanceleaf moonwort	G5T4T5	S3	RMNP
Botrychium minganense	Mingan moonwort	G5	S3	RMNP, OSMP
Botrychium pinnatum	northern moonwort	G5	S2	
Botrychium simplex	least moonwort	G5	S2	
Botrychium simplex var. compositum	least moonwort	G5T3T4	S1	
Botrychium simplex var. simplex	least moonwort	G5T3T4	S2	
Botrypus virginianus	rattlesnake fern	G5	S1	OSMP
Cheilanthes fendleri	hardy fern	Unranked	Unranked	OSMP
Dryopteris expansa	spreading woodfern	G5	S1	RMNP
Dryopteris filix-mas	male fern	Unranked	Unranked	OSMP
Equisetum variegatum (Hippochaete variegata)	variegated scouringrush	G5	S3	RMNP
Isoëtes occidentalis	western quillwort	G4G5	S1	
Isoëtes tenella (I.echiniospora)	spiny-spore quillwort	G5?T5?	S2	RMNP
Pellaea wrightiana	Wright's cliffbrake	G5	S2	OSMP
Polypodium hesperium	western polypody	G5	S1S2	RMNP
Polypodium saximontanum	Rocky Mountain polypody	G3?	S3	OSMP
Selaginella weatherbiana	Weatherby's spike-moss	G3G4	S3S4	OSMP
Scragmena weatherbland	NONVASCULAR	030+	3334	OSIVII
Anacolia laevisphaera	anacolia moss	G5?	S1S3	
Anacolia menziesii	Menzies' anacolia moss	G4	S1S3	
Andreaea rupestris	andreaea moss	G5	S1S3	RMNP
Anoectangium handelii	andreaea moss	Unranked	Unranked	BCPOS
Aulacomnium palustre var. imbricatum	aulacomnium moss	G5TNR	S1S3	RMNP
•		Unranked	Unranked	BCPOS
Brachythecium hyalotapetum	brachythecium moss bryoerythrophyllum moss			BCPU3
Bryoerythrophyllum ferruginascens	, , , ,	G3G4	S1S3	
Bryum alpinum (Imbribryum alpinum)	alpine bryum moss	G4G5	S1S3	DAAND
Campylopus schimperi	Schimper's campylopus moss	G3G4	S1S3	RMNP
Didymodon anserinocapitatus Crimmia mallis (Hudrogrimmia mallis)	grimmia dru raeli mass	G1	S1	DNAND
Grimmia mollis (Hydrogrimmia mollis)	grimmia dry rock moss	G5	S1S3	RMNP
Grimmia teretinervis	grimmia dry rock moss	G3G5	S1S3	RMNP
Gymnomitrion corallioides	hada a sasta da	G4G5	S1S3	RMNP
Hylocomiastrum pyrenaicum	hylocomiastrum moss	G5	S1S3	RMNP
Hylocomium alaskanum	splendid feather moss	G5	S1S3	RMNP
Leptopterigynandrum austro-alpinum	alpine leptopterigynandrum moss	G3G5	S1S3	RMNP
Mnium blyttii	Blytt's calcareous moss	G5?	S1S3	RMNP

State Scientific Name	State Common Name	CNHP Global Rank	CHNP State Rank	Other Agency Ranking
Nardia geoscyphus		G5	S1S3	RMNP
Oreas martiana	oreas moss	G5?	S1S3	RMNP
Plagiothecium cavifolium	plagiothecium moss	G5	S1S3	RMNP
Pleurozium schreberi	Schreber's big red stem moss, feathermoss	G5	S1S3	RMNP
Pohlia tundrae	tundra pohlia moss	G2G3	S1S3	RMNP
Ptilium crista-castrensis	knights plume moss	G5	S1S3	
Rhytidiadelphus triquetrus	rough goose neck moss	Unranked	Unranked	BCPOS
Rhytidiopsis robusta	robust rhytidiopsis moss	Unranked	Unranked	BCPOS
Roellia roellii	Roell's moss	G4	S1S3	RMNP
Sphagnum angustifolium	narrowleaf peatmoss	G5	S2	USFS
Sphagnum contortum	contorted sphagnum	G5	S1S3	RMNP
- cp. rag. ram. co. rae. rae.	MONOCOTS			
Acorus calamus	sweet flag	G4?	S1	OSMP
Aristida basiramea	forked threeawn	G5	S2	OSMP
Bromus pubescens (Bromopsis pubescens)	hairy woodland brome	Unranked	Unranked	OSMP
Calypso bulbosa	fairy slipper orchid	Unranked	Unranked	OSMP
Carex capitata ssp. arctogena	capitate sedge	G5	S2	031111
Carex conoidea	openfield sedge	G5	S1	
Carex crawei	Crawe's sedge	G5	S1	
Carex deweyana	Dewey's sedge	Unranked	Unranked	OSMP
Carex diandra	lesser panicled sedge	G5	S2	USFS, RMNP
Carex disperma	soft-leaf sedge	Unranked	Unranked	OSMP
Carex lasiocarpa	whollyfruit sedge	G5	S2	031411
Carex limosa	mud sedge	G5	S2/S3	RMNP
Carex livida	livid sedge	G5	S1	USFS
Carex oreocharis	grassyslope sedge	G3	S3	RMNP, OSMP
Carex sartwellii	Sartwell's sedge	G5	S2	11111111 / 031111
Carex saximontana	Rocky Mountain sedge	G5	S2	OSMP
Carex sprenaelii	Sprengel's sedge	G5	S2	OSMP
Carex stenoptila	river bank sedge	G3	S3	RMNP
Carex sychnocephala	manyhead sedge	G5	SH	TATAL
Carex torreyi	Torrey sedge	G4G5	S1	OSMP
Corallorhiza striata	striped coralroot	Unranked	Unranked	OSMP
Corallorhiza wisteriana	spring coralroot	Unranked	Unranked	OSMP
Cypripedium fasciculatum	clustered lady's slipper	G4	S3S4	RMNP
Cypripedium parviflorum (C. calceolus ssp. parviflorum)	lesser yellow lady's slipper	G5	S2	USFS
Eriophorum gracile	slender cottongrass	G5	S1S2	USFS
Hesperostipa spartea	porcupinegrass	Unranked	Unranked	OSMP
Juncus brachycephalus	smallhead rush	G5	S1	
Juncus filiformis	thread rush	Unranked	Unranked	BCPOS
Juncus tweedyi (J. brevicaudatus)	Tweedy's rush	G5	S1	RMNP
Juncus vaseyi	Vasey's rush	G5	S1	RMNP
Kobresia simpliciuscula	simple bog sedge	G5	S1	
Lilium philadelphicum	wood lily	G5	S3S4	RMNP, OSMP
Lipocarpha aristulata (Hemicarpha micrantha)	awned halfchaff sedge	Unranked	Unranked	BCPOS
Listera borealis	northern twayblade	G5	S2	RMNP

State Scientific Name	State Common Name	CNHP Global Rank	CHNP State Rank	Other Agency Ranking
Listera convallarioides	broadlipped twayblade	G5	S2	RMNP, OSMP
Listera cordata	heartleaf twayblade	Unranked	Unranked	BCPOS
Luzula subcapitata	Colorado wood rush	G3	S3	RMNP
Malaxis monophyllos (M. brachypoda, M. monophyllos ssp. brachypoda)	white adder mouth orchid	G5T4T5	S1	USFS, OSMP
Phippsia algida	icegrass	G5	S2	
Piperia unalascensis	slender-spire orchid	Unranked	Unranked	OSMP
Potamogeton diversifolius	waterthread pondweed	G5	S1	OSMP
Potamogeton epihydrus	ribbonleaf pondweed	Unranked	Unranked	BCPOS
Ruppia cirrhosa	spiral ditchgrass	Unranked	Unranked	BCPOS
Schizachne purpurascens	false melic, purple oat	Unranked	Unranked	OSMP
Sisyrinchium pallidum	pale blue-eyed grass	G3	S3	BLM, RMNP
Smilax lasioneura	Blue Ridge carrionflower	G5	S3S4	OSMP
Spiranthes diluvialis	Ute ladies'-tresses	G2G3	S2	LT, SWAP Tier 1, OSMP
	DICOTS			
Aletes humilis	Colorado aletes	G2G3	S2S3	RMNP
Alsinanthe stricta (Minuartia stricta)	bog stitchwort, rock sandwort	Unranked	Unranked	RMNP
Amorpha nana	dwarf leadplant	G5	S2	OSMP
Anagallis minima (Centunculus minimus)	Chaffweed	G5	S1	OSMP
Antennaria howelii	Howell's pussytoes	Unranked	Unranked	OSMP
Apios americana	American groundnut	G5	S1	OSMP
Aquilegia saximontana	Rocky Mountain blue columbine	G3	S3	RMNP
Aralia nudicaulis	wild sarsaparilla	Unranked	Unranked	OSMP
Artemisia pattersonii	Patterson's wormwood	G3G4	S2S3	RMNP
Artemisia tridentata ssp. vaseyana (Seriphidium vaseyanum)	mountain sagebrush	Unranked	Unranked	BCPOS
Asclepias stenophylla	narrow-leaved milkweed	G4G5	S2	OSMP
Astragalus canadensis	Canadian milkvetch	Unranked	Unranked	OSMP
Astragalus sparsiflorus	Front Range milkvetch	G2	S2	SWAP Tier 2
Betula papyrifera	paper birch	G5	S1	OSMP
Castilleja puberula	shortflower Indian paintbrush, downy indian-paintbrush	G3	S2S3	SWAP Tier 2, RMNP
Chionophila jamesii	Rocky Mountain snowlover	G4?	S3S4	RMNP
Chrysosplenium tetrandrum	northern golden saxifrage	Unranked	Unranked	BCPOS
Claytonia rubra	redstem springbeauty	G5	S1	
Corylus cornuta	beaked hazelnut	Unranked	Unranked	OSMP
Crataegus chrysocarpa	fireberry, yellow hawthorn	G5	S1	
Crocanthemum bicknellii (Helianthemum bicknellii)	hoary frostweed	G5	S2	OSMP
Draba crassa	thickleaf draba	G3G4	S3	RMNP
Draba exunguiculata	clawless draba	G2	S2	SWAP Tier 2, USFS
Draba fladnizensis	Austrian draba, arctic draba	G5	S3	RMNP
Draba grayana	Gray's draba	G3	S3	SWAP Tier 2, USFS, RMNP
Draba streptobrachia	alpine tundra draba	G3	S3	RMNP
Drymaria effusa var. depressa	pinewoods drymary, spreading drymaria	G4T4	S1	RMNP

State Scientific Name	State Common Name	CNHP Global Rank	CHNP State Rank	Other Agency Ranking
Eustoma exaltatum ssp. russellianum (Eustoma grandiflorum)	showy prairie gentian	G5T5?	S3S4	OSMP
Humulus neomexicanus	common hop	Unranked	Unranked	OSMP
Lactuca biennis	tall blue lettuce	Unranked	Unranked	OSMP
Lactuca canadensis	Canada lettuce	Unranked	Unranked	OSMP
Lemna minuta	least duckweed	Unranked	Unranked	BCPOS
Liatris ligulistylis	Rocky Mountain blazing star, gay- feather	G5?	S2	RMNP, OSMP
Machaeranthera coloradoensis	Colorado tansyaster	G3	S3	USFS
Menyanthes trifoliata	buckbean	Unranked	Unranked	BCPOS
Mentzelia sinuata (Mentzelia speciosa; Nuttallia sinuata; Nuttallia multiflora)	leechleaf blazingstar, wavy- leaf stickleaf	G3	\$3	RMNP, OSMP
Mimulus gemmiparus	Rocky Mountain monkeyflower, budding monkeyflower	G1	S1	SWAP Tier 2, USFS, RMNP
Oenothera coloradensis (Gaura neomexicana ssp. coloradensis)	Colorado butterfly plant	G3T2	S1	SWAP Tier 1, OSMP
Osmorhiza longistylis	longstyle sweetroot	Unranked	Unranked	OSMP
Oxytropis parryi	Parry's oxytrope	G5	S1	
Packera debilis	weak groundsel	G4	S1	
Papaver radicatum ssp. kluanense (P. kluanense, P. lapponicum ssp. occidentale)	rooted poppy, alpine poppy	G5T4	S3S4	RMNP
Parnassia kotzebuei	Kotzebue's grass of parnassus	G5	S2	USFS, RMNP
Pediocactus simpsonii	mountain ball cactus	G4	Unranked	BCPOS, OSMP
Pediomelum argophyllum	silverleaf Indian breadroot, silver-leaf scurf pea	Unranked	Unranked	BCPOS, OSMP
Pediomelum esculentum	large Indian breadroot	Unranked	Unranked	BCPOS
Penstemon harbourii	Harbour's beardtongue	G3G4	S3S4	RMNP
Penstemon gracilis	lilac penstemon	Unranked	Unranked	OSMP
Pericome caudata	mountain tail-leaf	Unranked	Unranked	OSMP
Phacelia denticulata	Rocky Mountain phacelia	G3	S2	
Physaria bellii	Bell's twinpod	G2G3	S2S3	SWAP Tier 2, OSMP
Physaria bellii x vitulifera	twinpod hybrid	GNA	S1	
Physaria vitulifera	fliddleleaf twinpod	G3	S3	OSMP
Potentilla ambigens	silkyleaf cinquefoil	G3	S2	
Potentilla rupincola (P. effusa var. rupincola)	rock cinquefoil	G5T2	S2	SWAP Tier 2, USFS, RMNP
Pyrola picta	whiteveined wintergreen, pictureleaf wintergreen	G4G5	S3S4	RMNP
Ranunculus abortivus	littleleaf buttercup	Unranked	Unranked	OSMP
Ranunculus gelidus ssp. grayi (R. karelinii)	ice cold buttercup, tundra buttercup	G5	S2	
Rotala ramosior	toothcup	G5	S1	OSMP
Rubus pubescens var. pubescens (Cylactis pubescens)	dwarf red blackberry	Unranked	Unranked	OSMP
Salix candida	sageleaf willow	G5	S2	USFS
Salix serissima	autumn willow	G5	S1	USFS, RMNP
Sanicula marilandica	Maryland sanicula	Unranked	Unranked	OSMP
Stuckenia vaginata	sheathed pondweed	Unranked	Unranked	BCPOS
Telesonix jamesii	James's telesonix	G3G4	S3	SWAP Tier 2, RMNP
Thelypodium sagittatum	arrow thelypody	G4	S1	

State Scientific Name	State Common Name	CNHP Global Rank	CHNP State Rank	Other Agency Ranking
Tonestus Iyallii (Haplopappus Iyallii)	Lyall's goldenweed	Unranked	Unranked	RMNP
Triodanis leptocarpa	slim-pod Venus's Looking-glass	G5?	S1	OSMP
Utricularia minor	lesser bladderwort	G5	S3	USFS
Utricularia ochroleuca	yellowishwhite bladderwort	G4G5	S1	
Viola pedatifida	prairie violet	G5	S2	OSMP
Viola selkirkii	Selkirk's violet	G5	S2	USFS, RMNP
	SIGNIFICANT NATURAL COMMUNITIES			
Abies lasiocarpa - Picea engelmannii / Moss Forest	Subalpine Fir - Engelmann Spruce / Moss Forest	G4	SU	
Achnatherum hymenoides Shale Barren Grassland	Indian Ricegrass Shale Barren Grassland	G2	SU	
Alnus incana - Salix (monticola, lucida, ligulifolia) Wet Shrubland	Gray Alder - (Park Willow, Shining Willow, Strapleaf Willow) Wet Shrubland	G3	S 3	
Alnus incana - Salix drummondiana Wet Shrubland	Gray Alder - Drummond's Willow Wet Shrubland	G3	S3	
Alnus incana / Equisetum arvense Wet Shrubland	Gray Alder / Field Horsetail Wet Shrubland	G3	S1	
Alnus incana / Mesic Forbs Wet Shrubland	Thinleaf Alder / Mesic Forb Riparian Shrubland	G3	S3	
Alnus incana / Mesic Graminoids Wet Shrubland	Gray Alder / Mesic Graminoids Wet Shrubland	G3	S2	
Andropogon gerardii - Schizachyrium scoparium Northwestern Plains Grassland	Big Bluestem - Little Bluestem Northwestern Plains Grassland	G2?	S2	
Andropogon gerardii - Sorghastrum nutans West-Central Plains Grassland	Big Bluestem - Indiangrass West- Central Plains Grassland	G2	S2	
Andropogon gerardii - Sporobolus heterolepis Western Foothills Grassland	Big Bluestem - Prairie Dropseed Western Foothills Grassland	G2	S1	
Betula glandulosa / Sphagnum spp. Shrub Fen	Dwarf Birch / Sphagnum Shrubland	G2	S2	
Betula occidentalis / Maianthemum stellatum Wet Shrubland	Water Birch / Starry False Lily-of-the- Valley Wet Shrubland	G4?	S 3	
Betula occidentalis / Mesic Graminoids Wet Shrubland	Water Birch / Mesic Graminoids Wet Shrubland	G3	S2	
Bouteloua gracilis - Bouteloua hirsuta Grassland	Blue Grama - Hairy Grama Grassland	G3G4	SU	
Bouteloua gracilis - Bouteloua dactyloides Grassland	Blue Grama - Buffalograss Grassland	G4	S2?	
Calamagrostis stricta Wet Meadow	Slimstem Reedgrass Wet Meadow	GU	S2S3	
Caltha leptosepala Wet Meadow	White Marsh-marigold Wet Meadow	G4	S4	
Carex aquatilis / Sphagnum spp. Fen	Water Sedge - Peatmoss species Fen	G2G3	S2S3	
Carex diandra Wet Meadow Fen	Lesser Panicled Sedge Wet Meadow Fen	GNR	S1	
Carex lasiocarpa Fen	Woolly-fruit Sedge Fen	G4?	S1	
Carex praegracilis Wet Meadow	Clustered Field Sedge Wet Meadow	G3G4	S2	
Carex rupestris - Trifolium dasyphyllum Alpine Turf	Curly Sedge - Alpine Clover Alpine Turf	G3G4	S1	
Carex saxatilis Fen	Rock Sedge Fen	G3	S1	
Celtis laevigata var. reticulata / Pseudoroegneria spicata Wet Scrub	Netleaf Hackberry / Bluebunch Wheatgrass Wet Scrub	G2G3	S1	

State Scientific Name	State Common Name	CNHP Global Rank	CHNP State Rank	Other Agency Ranking
Cercocarpus montanus / Elymus lanceolatus ssp. lanceolatus Shrubland	Mountain Mahogany / Griffith's Wheatgrass Shrubland	GU	S2	
Cercocarpus montanus - Rhus trilobata / Andropogon gerardii Shrubland	Mountain Mahogany - Skunkbush / Big Bluestem Shrubland	G2G3	S2	
Cercocarpus montanus / Achnatherum scribneri Shrubland	Alderleaf Mountain-mahogany / Scribner's Needlegrass Shrubland	G3	\$3	
Cercocarpus montanus / Hesperostipa comata Shrubland	Alderleaf Mountain-mahogany / Needle-and-Thread Shrubland	G2	S2	
Cercocarpus montanus / Hesperostipa neomexicana Shrubland	Alderleaf Mountain-mahogany / New Mexico Feathergrass Shrubland	G2G3	S2	
Corylus cornuta Wet Shrubland	Beaked Hazelnut Wet Shrubland	G3	S1	
Danthonia parryi Grassland	Parry's Oatgrass Grassland	G3	S3	
Deschampsia cespitosa - Wet Meadow	Tufted Hairgrass - Wet Meadow	G4	S4	
Distichlis spicata Alkaline Wet Meadow	Salt Meadows	G5	S5	
Eleocharis quinqueflora Fen	Few-flower Spikerush Fen	G4	S4	
Eleocharis rostellata Marsh	Beaked Spikerush Marsh	G3	S2	
Festuca thurberi Subalpine Grassland	Thurber's Fescue Subalpine Grassland	G3	S1S2	
Geum rossii - Trifolium ssp. Alpine Turf	Ross' Avens - Clover species Alpine Turf	G3	S2	
Glyceria grandis Wet Meadow	American Mannagrass Wet Meadow	G2?	S1	
Hesperostipa comata - Achnatherum hymenoides Grassland	Needle-and-Thread - Indian Ricegrass Grassland	G2?	S1	
<i>Hesperostipa comata - Bouteloua gracilis</i> Central Grassland	Needle-and-Thread - Blue Grama Central Grassland	GNR	S2	
Hesperostipa comata Colorado Front Range Grassland	Needle-and-Thread Colorado Front Range Grassland	G1G2	S2	
Hesperostipa neomexicana Grassland	New Mexico Feathergrass Grassland	G3	S2	
Juncus parryi / Sibbaldia procumbens Alpine Snowbed	Parry's Rush / Creeping Sibbaldia Alpine Snowbed	G3G4	S1	
Kobresia myosuroides - Carex rupestris var. drummondiana Alpine Turf	Bellardi Bog Sedge - Drummond's Sedge Alpine Turf	G3	S1	
Muhlenbergia montana Grassland	Mountain Muhly Grassland	G3G4	S2	
Muhlenbergia montana - Hesperostipa comata Grassland	Mountain Muhly - Needle-and-Thread Grassland	G1G2	S2	
Pascopyrum smithii - Eleocharis spp. Wet Meadow	Western Wheatgrass - Spikerush species Wet Meadow	G1	S1	
Picea engelmannii / Trifolium dasyphyllum Forest	Engelmann Spruce / Alpine Clover Forest	G2?	S2	
Picea pungens / Alnus incana Riparian Woodland	Blue Spruce / Gray Alder Riparian Woodland	G3	S3	
Picea pungens / Betula occidentalis Riparian Woodland	Blue Spruce / Water Birch Riparian Woodland	G2	S2	
Picea pungens / Linnaea borealis Forest	Blue Spruce / Twinflower Forest	G4	SU	
Pinus flexilis / Arctostaphylos uva-ursi Woodland	Limber Pine / Kinnikinnick Woodland	G4	S1	
Pinus flexilis / Juniperus communis Woodland	Limber Pine / Common Juniper Woodland	G5	S5	

State Scientific Name	State Common Name	CNHP Global Rank	CHNP State Rank	Other Agency Ranking
Pinus ponderosa / Artemisia tridentata ssp. vaseyana Woodland	Ponderosa Pine / Mountain Big Sagebrush Woodland	GNR	S1	
Pinus ponderosa / Carex inops ssp. heliophila Woodland	Ponderosa Pine / Sun Sedge Woodland	G3G4	S1	
Pinus ponderosa / Cercocarpus montanus / Andropogon gerardii Open Woodland	Ponderosa Pine / Alderleaf Mountain- mahogany / Big Bluestem Open Woodland	G2	S2	
Pinus ponderosa / Leucopoa kingii Woodland	Ponderosa Pine / Spike Fescue Woodland	G3	S3	
Pinus ponderosa / Muhlenbergia montana Woodland	Ponderosa Pine / Mountain Muhly Woodland	G4G5	S2	
Pinus ponderosa var. scopulorum / Purshia tridentata Southern Rocky Mountain Woodland	Ponderosa Pine / Antelope Bitterbrush Southern Rocky Mountain Woodland	G3G5	S5	
Pinus ponderosa / Schizachyrium scoparium Woodland	Ponderosa Pine / Little Bluestem Woodland	G3G4	S1	
Populus angustifolia / Alnus incana Riparian Woodland	Narrowleaf Cottonwood / Gray Alder Riparian Woodland	G3	S 3	
Populus angustifolia / Betula occidentalis Riparian Woodland	Narrowleaf Cottonwood / Water Birch Riparian Woodland	G3	S3	
Populus angustifolia / Salix irrorata Riparian Woodland	Narrowleaf Cottonwood / Dewystem Willow Riparian Woodland	G2	S2	
Populus balsamifera Woodland	Balsam Poplar Woodland	GU	S2	
Populus deltoides - (Salix amygdaloides) / Salix (exigua, interior) Floodplain Woodland	Eastern Cottonwood - (Peachleaf Willow) / (Narrowleaf Willow, Sandbar Willow) Floodplain Woodland	G3G4	\$3	
Populus tremuloides / Acer glabrum Forest	Quaking Aspen / Rocky Mountain Maple Forest	G3	\$3	
Populus tremuloides / Alnus incana Riparian Forest	Quaking Aspen / Gray Alder Riparian Forest	G3	S4	
Populus tremuloides / Betula occidentalis Riparian Forest	Quaking Aspen / Water Birch Riparian Forest	G3	S2	
Populus tremuloides / Calamagrostis canadensis Riparian Forest	Quaking Aspen / Bluejoint Swamp Forest	G3	SU	
Populus tremuloides / Corylus cornuta Forest	Quaking Aspen / Beaked Hazelnut Forest	G3	S1	
Populus tremuloides / Lonicera involucrata Forest	Quaking Aspen / Twinberry Honeysuckle Forest	G3	S1	
Populus tremuloides / Ribes montigenum Riparian Forest	Quaking Aspen / Gooseberry Currant Riparian Forest	G2	SU	
Populus tremuloides / Vaccinium myrtillus Forest	Quaking Aspen / Whortleberry Forest	G3	S1	
Potamogeton natans Aquatic Vegetation	Floating Pondweed Aquatic Vegetation	G5?	S1	
Pseudotsuga menziesii / Betula occidentalis Riparian Woodland	Douglas-fir / Water Birch Riparian Woodland	G3?	S2	
Pseudotsuga menziesii / Paxistima myrsinites Forest	Douglas-fir / Oregon Boxleaf Forest	G2G3	S2	

State Scientific Name	State Common Name	CNHP Global Rank	CHNP State Rank	Other Agency Ranking
Purshia tridentata / Artemisia frigida / Hesperostipa comata Shrubland	Antelope Bitterbrush / Prairie Sagewort / Needle-and-Thread Shrubland	G1G2	S1S2	
Purshia tridentata / Muhlenbergia montana Shrubland	Antelope Bitterbrush / Mountain Muhly Shrubland	G2	S2	
Rhus trilobata Moist Wet Shrubland	Skunkbush Sumac Moist Wet Shrubland	G3	S3	
Rhus trilobata Rocky Mountain Shrubland	Skunkbush Sumac Rocky Mountain Shrubland	G2	S2	
Salix arctica / Salix nivalus Dwarf Shrubland	Arctic Willow - Net-Veined Willow Shrubland	G2GQ	S2	
Salix bebbiana Wet Shrubland	Bebb's Willow Wet Shrubland	G3?	S2	
Salix boothii / Calamagrostis canadensis Shrubland	Booth Willow / Canadian Reed Grass Shrubland	G3G4Q	S1	
Salix boothii / Carex utriculata Shrubland	Booth's Willow / Beaked Sedge Shrubland	G4	S2	
Salix boothii / Deschampsia caespitosa / Geum rossii Wet Shrubland	Booth's Willow / Tufted Hairgrass - Ross' Avens Wet Shrubland	G4	S4	
Salix boothii Mesic Forbs Wet Shrubland	Booth's Willow / Mesic Forbs Wet Shrubland	G3	S3	
Salix boothii Mesic Graminoids Wet Shrubland	Booth's Willow / Mesic Graminoids Wet Shrubland	G3?	S3	
Salix brachycarpa / Carex aquatilis Wet Shrubland	Short-fruit Willow / Water Sedge Wet Shrubland	G2G3	S2	
Salix drummondiana / Calamagrostis canadensis Wet Shrubland	Drummond's Willow / Bluejoint Wet Shrubland	G3	S3	
Salix geyeriana - Salix monticola / Calamagrostis canadensis Wet Shrubland	Geyer's Willow - Park Willow / Bluejoint Wet Shrubland	G3	S2	
Salix geyeriana / Calamagrostis canadensis Wet Shrubland	Geyer's Willow / Bluejoint Wet Shrubland	G5	S2	
Salix geyeriana / Carex aquatilis Wet Shrubland	Geyer's Willow / Water Sedge Wet Shrubland	G3	S2	
Salix monticola / Calamagrostis canadensis Wet Shrubland	Park Willow / Bluejoint Wet Shrubland	G3	S3	
Salix monticola / Carex aquatilis Wet Shrubland	Park Willow / Water Sedge Wet Shrubland	G3	S2	
Salix monticola / Carex utriculata Wet Shrubland	Park Willow / Northwest Territory Sedge Wet Shrubland	G3	S3	
Salix monticola / Mesic Graminoids Wet Shrubland	Park Willow / Mesic Graminoids Wet Shrubland	G3	S3	
Salix planifolia / Deschampsia caespitosa Wet Shrubland	Diamondleaf Willow / Tufted Hairgrass Wet Shrubland	G2G3	S2	
Salix wolfii / Mesic Forbs Wet Shrubland	Wolf's Willow / Mesic Forbs Wet Shrubland	G3	S3	
Schizachyrium scoparium- Bouteloua curtipendula Western Great Plains Grassland	Little Bluestem - Sideoats Grama Western Great Plains Grassland	G3	S2	
Spartina pectinata Western Wet Meadow	Prairie Cordgrass Western Wet Meadow	G3?	S2	
Suaeda calceoliformis Wet Meadow	Pursh Seepweed Wet Meadow	GNR	SU	
Symphoricarpos occidentalis Shrubland	Western Snowberry Shrubland	G4G5	S4	
SPECIES WIT	H THE POTENTIAL TO OCCUR IN BOULDE	R COUNTY		
Andreaea heinemannii		G3G5	S1S3	RMNP

Boulder County Species of Special Concern and Significant Natural Communities

State Scientific Name	State Common Name	CNHP Global Rank	CHNP State Rank	Other Agency Ranking
Botrychium tunux	Moosewort	G3G4	S2	
Carex leptalea	bristle-stalk sedge	G5	S1	RMNP
Cystopteris montana	mountain bladder fern	G5	S1	RMNP
Draba porsildii	Porsild's draba	Unranked	Unranked	RMNP
Erocallis triphylla	Dwarf spring beauty	G4?	S2	RMNP
Heteranthera limosa	blue mudplantain	Unranked	Unranked	BCPOS
Lewisia rediviva	Bitterroot	G5	S3	RMNP
Myosurus apetalus var. montanus	bristly mousetail	Unranked	Unranked	BCPOS
Oligoneuron album (Solidago ptarmicoides, Unamia alba)	prairie goldenrod	G5	S2	
Potamogeton praelongus	whitestem pondweed	G5	S1	
Rhytidium rugosum	golden glade-moss	G5	S1S3	RMNP
Ribes americanum	American black current	G5	S2	
Sagittaria brevirostra	shortbeak arrowhead	Unranked	Unranked	BCPOS

DEFINITIONS

Federal Status

ESA, United States Endangered Species Act

LE, Listed Endangered

LT, Listed Threatened

C, Candidate for listing

Colorado Natural Heritage Program (CNHP)/NatureServe Imperilment Ranks*

G-Rank: Global Rank, S-Rank: Colorado Rank

G/S1, Critically Imperiled

G/S2, Imperiled

G/S3, Vulnerable to extirpation, typically between 21-100 occurrences.

G/S4, Apparently secure

G/S5 Secure

G/S?, Unranked. Some evidence that species may be imperiled, but awaiting formal rarity ranking.

G/SU, Unrankable due to lack of information or substantially conflicting information.

G/SH, Possibly extirpated or extinct.

GQ, Indicates uncertainty about taxonomic status.

G/S#?, Indicates uncertainty about an assigned rank, or the rank has not yet been assessed.

G#T#, Trinomial rank (T) is used for subspecies or varieties. These species or subspecies are ranked on the same criteria as G1- G5.

GNR/SNR, Global not ranked/State not ranked. CNHP has not yet looked at this species.

TNR, Not yet ranked globally due to lack of information.

*Note: Where two numbers appear in a global or state rank, e.g., S2S3, the actual rank of the element falls between the two numbers. CNHP experts tend to round up to the more conservative number, e.g., if S2S3, consider the species a 'S2' until further information is available (Jill Handwerk, personal communication).

(BLM) Bureau of Land Management Colorado Sensitive Species List

Sensitive plant species or communities

(BCPOS) Boulder County Parks & Open Space Sensitive Status

Sensitive species within Boulder County

(OSMP) City of Boulder Open Space and Mountain Parks Sensitive Status

Sensitive plant species or communities as designated on OSMP lands.

(CPW) Colorado Parks and Wildlife State Wildlife Action Plan (SWAP)

CPW Rare Plant Addendum to the SWAP (2015)

(RMNP) National Park Service, Rocky Mountain National Park Sensitive Status

Sensitive species appearing on NPS' 'State Endangered, Threatened or Rare Species for Rocky Mountain National Park' list (NPS 2006).

(USFS) United States Forest Service Sensitive Status

Indicates a sensitive species designated by the USFS Rocky Mountain Regional Forester to occur on USFS managed lands within Boulder County.

ATTACHMENT E. Excerpts from Carolyn Holmberg Preserve at Rock Creek Farm Management Plan 2020 Update

Property Update-Natural Resources

Wildlife page 29:

CWH #36 is a discrete, 40-acre exclusion set aside for black-tailed prairie dogs and nesting burrowing owls, with confirmed presence of Ord's kangaroo rat. This 40-acre site was established by the BOCC. It was designated as CWH in 1983 and had been farmed in the past. The 2002 plan envisioned that CWH #36 could be successfully managed given that the surrounding land use is designated for agricultural operations. However, changes in farming operations have intensified the use to include installation of pivot irrigation, increased visitation as part of the Fall U-Pick-Em pumpkin agritourism, an overhead utility line, and increased herbivory by a dense and confined prairie dog colony. These changes have reduced the suitability of the habitat to support nesting burrowing owls.

3.1 Development of Management Direction starting on page 39:

The POS ID team used the list of planning issues to develop a matrix of management options. Those were then assessed with the goal of defining what is desirable and achievable for the management of any given resource while considering the impacts on other resources. This framework is intended to ensure each resource of the property is provided for and maintained through balanced, sound, informed, and sustainable land management practices.

The team determined several issues needed an assessment of several options to identity a preferred alternative as a staff recommendation for guiding future land management. These issues generally involve an intersection of resource uses. Therefore, some degree of compromise is needed to reduce conflict and still ensure the vision and goals of the property can be sustainably achieved. They include:

1. Designation and use of 40-acre burrowing owl preserve and field 65 – Subsequent to the 1987 revision of the management plan, the BOCC set aside 40 acres of non-irrigated dryland cropland that was no longer in production in the northern end of the property as a prairie dog/burrowing owl preserve. This area was set aside because of the prevalence of nesting burrowing owls in this area. Since 2002, BCPOS staff and the agricultural tenant have spent considerable time and effort to manage prairie dogs that migrate off the 40-acre preserve into the adjacent cultivated fields designated as NPD, as well as installing and maintaining barrier fencing materials.

3.2 Management Direction

The following section details the 13 planning issues listed above that need resolution to improve land management at CHP/RCF. This section provides a summary of each planning issue and includes a set of objectives, background information, opportunities and options considered, as well as the proposed recommendations for management direction.

#1 DESIGNATION AND USE OF 40-ACRE BURROWING OWL PRESERVE AND FIELD 65

- 1. Objectives
 - Emphasize contiguous wildlife habitat in the southern portion of the property
 - Encourage more efficient use of agricultural lands of statewide and local importance
 - Consolidate cropland management
 - Minimize challenges of managing prairie dogs in surrounding agricultural/NPD areas

Background The BOCC set aside field 7 as a burrowing owl preserve subsequent to a management plan amendment completed for CHP/RCF in the late 1980s. Located in the northern end of the property, field 7 had been non-irrigated dryland that was no longer in active agricultural production. Field 65, located west of 104th Street and north of the existing Cradleboard Trail, is designated as a Multiple Objective Area with active prairie dog colonies and includes rangeland and dryland cropland.

The preserve on field 7 is surrounded by active irrigated cropland, which is designated as NPD. A handful of burrowing owl nests were observed on the preserve between 2001 and 2012, when the last nesting occurred. It is speculated that changed conditions, including the installation of a center pivot and visitor use activities associated with the U-Pick-Em pumpkin fest, have affected the potential for successful nesting activities. The size of this fragmented habitat patch may be contributing to unsuccessful nesting activities. Prairie dogs often encroach onto surrounding NPD cropland. Management activities to contain the prairie dog colony requires ongoing levels of high maintenance and funding.

Recommendation

The designation of the current 40-acre preserve (field 7) will be changed to support active agricultural operations. Although it might remain rangeland in the short term, it most likely would ultimately be transferred to irrigated cropland (it was non-irrigated dryland cropland before). There is the potential to relocate a future center pivot sprinkler. An existing overhead power line would need to be relocated underground to do so.

Field 65 will be reclaimed to perennial grassland to support contiguous wildlife habitat area and grasslands west of South 104th Street. Grassland restoration will require an initial cover crop to be planted. Livestock grazing will be used to remove cover crop and manage weeds as part of restoration efforts. Once reseeding of perennial grasses occurs, a respite from grazing is anticipated for two to five years to allow successful establishment. By consolidating agricultural acreage and emphasizing prairie dogs and grassland restoration in the southern and western parts of the property, BCPOS will be able to more realistically manage areas suitable for burrowing owl nesting. These contiguous acres provide areas relatively undisturbed by recreational or agricultural activities.

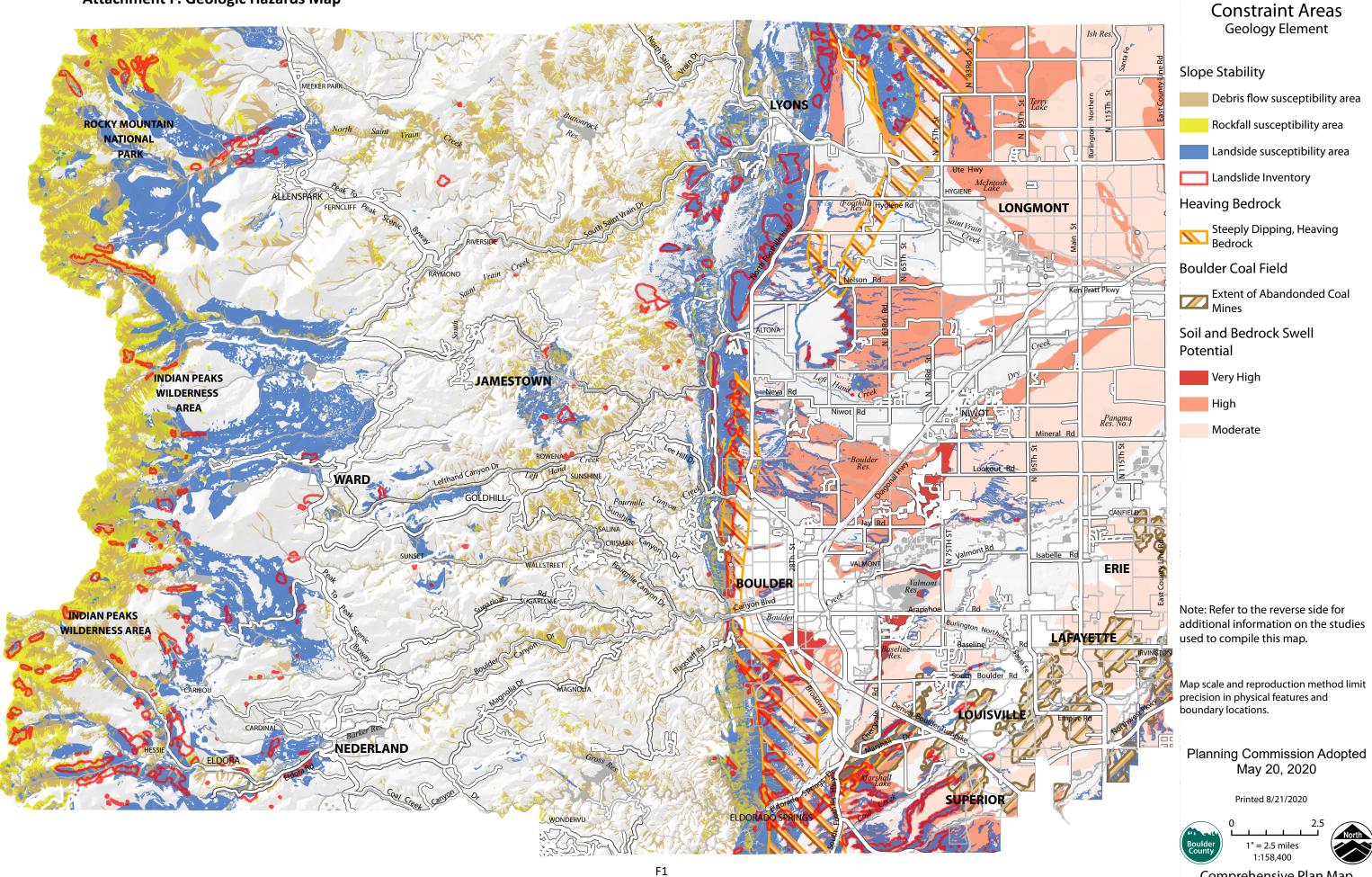
Field 7

- 1. Change designation and use to NPD irrigated cropland in support of active agricultural operation
- 2. Place existing overhead power line underground in order to irrigate this field with a center pivot or lateral sprinkler
- 3. Relocate prairie dogs to suitable areas within BCPOS lands using the guidelines and relocation criteria defined in the Prairie Dog Policy

Field 65

- 1. Discontinue crop production as part of the agricultural operation
- 2. Temporarily defer livestock grazing until the plant community recovers
- 3. Following grassland restoration and after an estimated two- to five-year respite, continue livestock grazing as an allowable use through a prescriptive grazing plan, as described in the grassland restoration recommendations (below), in consideration of goals for sustaining prairie dog habitat

Attachment F. Geologic Hazards Map



Printed 8/21/2020

1" = 2.5 miles 1:158,400

Geologic Hazard &

Geology Element

Studies Used to Compile This Map

Debris Flow Susceptibility Area

Cesare, Inc., Geologic Hazard Datasets, 2019 Revisions, Project No. 16.3097; May 9, 2019. Dataset: *Debris Flow Susceptibility*

Colorado Geological Survey, Kevin M. McCoy; Transmittal Information for Draft Maps Debris Flow Susceptibility Mapping in the Gold Run and Ingram Gulch Areas, Boulder County, Colorado; November 30, 2016.

Datasets: Gold Run Susceptible Areas, Ingram Gulch Susceptible Areas

Colorado Geological Survey, Matthew L. Morgan, Jonathan L. White, F. Scot Fitzgerald, Karen A. Berry and Karen A. Morgan; Foothill and Mountainous Regions in Boulder County That May Be Susceptible to Landslides, Earth and Debris/Mud Flows; May 2, 2014.

Dataset: Debris Flow Susceptibility

Rockfall Susceptibility Area

Cesare, Inc., Geologic Hazard Datasets, 2019 Revisions, Project No. 16.3097; May 9, 2019.

Datasets: Rockfall Susceptibility

Landslide Susceptibility Area

Cesare, Inc., Geologic Hazard Datasets, 2019 Revisions, Project No. 16.3097; May 9, 2019. Dataset: *Landslide Susceptibility*

Colorado Geological Survey, Kassandra Lindsey; OF-19-06 Landslide Inventory and Susceptibility Map for Boulder County, Colorado. June 2019. Dataset: *Landslide Susceptibility*

Landslide Inventory

Cesare, Inc., Geologic Hazard Datasets, 2019 Revisions, Project No. 16.3097; May 9, 2019. Dataset: *Landslide Inventory*

Colorado Geological Survey, Kassandra Lindsey; OF-19-06 Landslide Inventory and Susceptibility Map for Boulder County, Colorado. June 2019. Dataset: *Landslide Inventory*

Steeply Dipping, Heaving Bedrock

Cesare, Inc., Geologic Hazard Study, Project No. 16.3097; March 31, 2017.

Dataset: Steeply Dipping, Heaving Bedrock

ZZZ Boulder Coal Field

United States Geological Survey, Roberts, S.S., Hynes, J.L., and Woodward, C.L.; Maps Showing the Extent or Mining, Locations or Mine Shafts, Adits, Air Shafts, and Bedrock Faults, and Thickness or Overburden Above Abandoned Coal Mines in the Boulder-Weld Coal Field, Boulder, Weld, and Adams Counties, Colorado: Geologic Investigations Series 1-27 35. 2001.

Dataset: Extents of Abandoned Coal Mines

Soil and Bedrock Swell Potentia

Colorado Geologic Survey, Hart, S.S. Potentially Swelling Soil and Rock in the Front Range Urban Corridor; 1974

Dataset: Swelling Soils and Bedrock